



Top Taxpayers for Tax Year 2017 For Tax District LANE COUNTY

Rank	Party Number	TaxPayer Name	# of Parcels	Tax Amount	Assessed Amt	Market Amt
1	1400229	IP EAT THREE LLC	23	3,769,418.52	304,861,835	306,625,193
2	1411830	COMCAST CORPORATION	9	3,565,432.82	208,134,400	226,580,141
3	1359672	VALLEY RIVER CENTER	13	2,100,061.92	123,128,734	143,638,484
4	1400194	VERIZON COMMUNICATIONS	53	1,723,831.45	110,046,000	110,046,000
5	1437642	SHEPARD INVESTMENT GROUP LLC	207	1,635,684.95	93,466,487	136,707,932
6	1423392	CENTURYLINK	182	1,557,611.17	100,479,300	100,479,300
7	1130492	NORTHWEST NATURAL GAS CO	89	1,536,206.85	106,087,000	106,087,000
8	1138124	PEACEHEALTH	49	1,305,205.92	661,019,656	1,027,873,918
9	1511214	BRFI GATEWAY LLC	6	1,285,788.25	73,987,847	97,529,168
10	1253045	WEYERHAEUSER COMPANY	1465	1,285,432.49	144,937,084	242,150,708

The software application we use to process property tax information in Lane County, Ascend, assigns party numbers to each individual listed on an account. When new records are entered or current records are updated, the system checks for an exact match on the name. If an exact match is found, the same party number is assigned. If no exact match is found, a new party number is assigned.



LANELY ORCCON

Top Taxpayers for Tax Year 2017 For Tax District CITY OF COBURG

Rank	Party Number	TaxPayer Name	# of Parcels	Tax Amount	Assessed Amt	Market Amt
1	1475892	APEL EXTRUSIONS INC	4	266,297.25	17,966,271	19,142,220
2	1508760	REARS MFG CO	2	121,110.96	7,655,042	10,748,130
3	1518328	CHAIRMAN WAY LLC	4	93,012.61	6,416,962	6,416,962
4	1430928	LOJO PROPERTIES LLC	3	81,608.13	5,162,699	7,160,800
5	1475593	REARS MANUFACTURING COMPANY	3	74,787.37	5,159,600	5,159,600
6	1317494	GEORGIA 01 LLC	3	71,820.54	4,918,536	5,356,740
7	1494237	EUGENE PREMIER RV RESORT LLC	4	69,840.18	4,413,867	11,095,592
8	1284376	COBURG 5 LLC	7	67,881.30	4,290,067	8,118,967
9	1079066	HERTZ EQUIPMENT RENTAL CORP	1	64,002.02	4,415,516	4,415,516
10	1520473	BROOKFIELD HOLDINGS LLC	1	60,527.35	16,086	1,063,002

The software application we use to process property tax information in Lane County, Ascend, assigns party numbers to each individual listed on an account. When new records are entered or current records are updated, the system checks for an exact match on the name. If an exact match is found, the same party number is assigned. If no exact match is found, a new party number is assigned.





Top Taxpayers for Tax Year 2017 For Tax District CITY OF COTTAGE GROVE

Rank	Party Number	TaxPayer Name	# of Parcels	Tax Amount	Assessed Amt	Market Amt
1	1236746	WAL-MART REAL ESTATE BUSINESS TRUST	1	187,534.33	10,206,672	16,837,059
2	1411819	CHARTER COMMUNICATIONS	1	98,595.00	5,399,500	5,919,819
3	1155475	SAFEWAY INC STORE #1458	3	94,781.04	5,236,397	5,862,563
4	1410565	GREGORY A FALK LLC	1	85,107.38	4,632,022	7,625,146
5	1110613	MAGNOLIA GARDENS ASSISTED	1	77,603.05	4,223,594	4,887,700
6	1192561	WHITTAKER-NORTHWEST PARTNERS	3	68,196.75	3,711,650	4,651,528
7	1459502	HONE INVESTMENTS LLC	1	64,945.92	3,534,722	5,590,954
8	1169850	STARFIRE LUMBER CO	7	63,383.15	3,566,851	4,566,414
9	1135628	PACIFICORP (PP&L)	3	61,444.91	3,533,000	3,533,000
10	1130492	NORTHWEST NATURAL GAS CO	4	60,766.59	3,494,000	3,494,000

The software application we use to process property tax information in Lane County, Ascend, assigns party numbers to each individual listed on an account. When new records are entered or current records are updated, the system checks for an exact match on the name. If an exact match is found, the same party number is assigned. If no exact match is found, a new party number is assigned.





Top Taxpayers for Tax Year 2017 For Tax District CITY OF CRESWELL

Rank	Party Number	TaxPayer Name	# of Parcels	Tax Amount	Assessed Amt	Market Amt
1	1334690	PLISKA INVESTMENTS LLC	27	80,401.36	5,439,603	7,891,109
2	1411819	CHARTER COMMUNICATIONS	1	57,726.29	3,869,100	4,241,943
3	1224388	MALK LLC	4	48,415.61	3,244,384	6,007,868
4	1423392	CENTURYLINK	4	42,696.06	2,957,200	2,957,200
5	1408114	COLUMBIA STATE BANK	2	41,253.29	2,763,909	5,286,177
6	1464407	NHI-REIT OF OREGON LLC	1	37,101.60	2,486,219	3,198,367
7	1230093	HAMMER BROTHERS LLC	3	34,773.50	2,336,291	2,734,704
8	1112269	MARQUESS PROPERTIES LTD	6	29,936.91	2,021,430	7,739,607
9	1490000	TRUJAK LLC	1	28,729.57	1,924,681	5,603,549
10	1130492	NORTHWEST NATURAL GAS CO	2	28,515.05	1,975,000	1,975,000

The software application we use to process property tax information in Lane County, Ascend, assigns party numbers to each individual listed on an account. When new records are entered or current records are updated, the system checks for an exact match on the name. If an exact match is found, the same party number is assigned. If no exact match is found, a new party number is assigned.





Top Taxpayers for Tax Year 2017 For Tax District CITY OF DUNES

Rank	Party Number	TaxPayer Name	# of Parcels	Tax Amount	Assessed Amt	Market Amt
1	1304737	POTTER FAMILY TRUST	5	16,178.83	1,554,976	1,768,694
2	1448137	BANG CHARLES HUNTER JR	3	14,681.81	1,385,648	1,575,352
3	1467642	AT THE LAKE LLC	5	14,264.54	1,291,852	2,871,628
4	1467487	CUMMINGS TRUST	2	11,989.55	1,158,062	1,158,984
5	1111959	MARINESI SANTO S TE	5	11,014.94	1,057,658	1,932,928
6	1030269	CENTRAL LINCOLN PUD	1	10,376.40	1,000,000	1,000,000
7	1087433	JACKSON DAVID W & KAREN S	7	10,253.01	910,119	1,289,275
8	1010088	BALANCO JOHN J & TONI M	1	9,587.27	901,500	1,020,158
9	1422775	D B DIMON PROPERTIES LLC	6	9,431.80	837,873	1,291,683
10	1341457	MIRVIS JOSEPH G	11	9,090.39	839,349	971,575

The software application we use to process property tax information in Lane County, Ascend, assigns party numbers to each individual listed on an account. When new records are entered or current records are updated, the system checks for an exact match on the name. If an exact match is found, the same party number is assigned. If no exact match is found, a new party number is assigned.





Top Taxpayers for Tax Year 2017 For Tax District CITY OF EUGENE

Rank	Party Number	TaxPayer Name	# of Parcels	Tax Amount	Assessed Amt	Market Amt
1	1411830	COMCAST CORPORATION	1	2,731,365.57	159,024,800	173,118,243
2	1359672	VALLEY RIVER CENTER	13	2,100,061.92	123,128,734	143,638,484
3	1400194	VERIZON COMMUNICATIONS	5	1,427,735.52	86,452,000	86,452,000
4	1437642	SHEPARD INVESTMENT GROUP LLC	78	1,151,464.82	64,916,553	91,074,017
5	1230342	MCKAY INVESTMENT COMPANY LLC	7	1,011,198.55	59,883,007	86,951,908
6	1423392	CENTURYLINK	7	831,620.27	49,737,600	49,737,600
7	1312855	CHASE VILLAGE LLC	3	767,623.82	41,071,146	75,252,121
8	1130492	NORTHWEST NATURAL GAS CO	7	687,948.70	41,260,000	41,260,000
9	1462302	ACC OP LLC GARDEN AVENUE	3	685,738.03	36,702,675	64,636,690
10	1464959	OREGON VA1C LLC	2	618,254.45	34,160,341	50,565,814

The software application we use to process property tax information in Lane County, Ascend, assigns party numbers to each individual listed on an account. When new records are entered or current records are updated, the system checks for an exact match on the name. If an exact match is found, the same party number is assigned. If no exact match is found, a new party number is assigned.





Top Taxpayers for Tax Year 2017 For Tax District CITY OF FLORENCE

Rank	Party Number	TaxPayer Name	# of Parcels	Tax Amount	Assessed Amt	Market Amt
1	1411819	CHARTER COMMUNICATIONS	1	138,455.04	9,966,100	10,926,475
2	1030269	CENTRAL LINCOLN PUD	8	128,635.61	9,459,000	9,459,000
3	1225849	FRED MEYER STORES INC	1	123,269.46	8,873,030	10,950,272
4	1395935	SPRUCE PARTNERS LLC	16	105,101.20	7,621,659	8,528,484
5	1155476	SAFEWAY INC STORE #363	1	69,338.44	4,991,034	7,615,496
6	1134039	OREGON PACIFIC BANKING CO	3	60,998.48	4,398,434	4,696,056
7	1399084	HANSON ROBERT J	8	46,963.19	3,382,652	4,453,540
8	1471605	SPG PROPERTIES LLC	80	45,142.16	3,471,049	4,725,834
9	1468045	RW RAD FLORENCE LLC	1	40,641.45	2,988,935	2,988,935
10	1184052	VAN DEVENDER KENNETH J TE	3	38,853.02	2,796,670	4,133,872

The software application we use to process property tax information in Lane County, Ascend, assigns party numbers to each individual listed on an account. When new records are entered or current records are updated, the system checks for an exact match on the name. If an exact match is found, the same party number is assigned. If no exact match is found, a new party number is assigned.





Top Taxpayers for Tax Year 2017 For Tax District CITY OF JUNCTION CITY

Rank	Party Number	TaxPayer Name	# of Parcels	Tax Amount	Assessed Amt	Market Amt
1	1490447	WINNEBAGO INDUSTRIES INC	9	192,313.51	11,618,166	12,376,033
2	1224271	MID-VALLEY PROPERTIES OF OREGON LLC	1	112,750.71	6,825,186	9,506,648
3	1155477	SAFEWAY INC STORE #386	2	70,006.09	4,237,708	4,887,473
4	1455486	FC RANGER RE JUNCTION CITY (OR) LLC	1	61,987.95	3,846,098	3,846,098
5	1002557	ACTA LIMITED PARTNERSHIP	6	56,397.48	3,438,765	4,171,768
6	1457922	4 HIM FOOD GROUP LLC	6	53,638.56	9,121,502	9,724,868
7	1390598	ALDER EMILY C	3	46,972.15	2,843,385	3,595,423
8	1002559	ACTA LTD	11	40,927.89	2,449,176	4,373,032
9	1130492	NORTHWEST NATURAL GAS CO	3	38,425.51	2,373,000	2,373,000
10	1417191	MEADOW ON PITNEY POND LLC	6	38,264.01	2,321,858	4,363,115

The software application we use to process property tax information in Lane County, Ascend, assigns party numbers to each individual listed on an account. When new records are entered or current records are updated, the system checks for an exact match on the name. If an exact match is found, the same party number is assigned. If no exact match is found, a new party number is assigned.





Top Taxpayers for Tax Year 2017 For Tax District CITY OF LOWELL

Rank	Party Number	TaxPayer Name	# of Parcels	Tax Amount	Assessed Amt	Market Amt
1	1182000	TU-MAC INC	1	21,797.08	1,853,510	1,853,510
2	1108464	LOWELL INDUSTRIAL DEVELOPMENT	3	16,479.16	1,396,807	1,407,380
3	1317880	GEORGE WILLIAM D & RUTH M	7	11,303.42	898,294	1,333,645
4	1490691	NELSON PATRICIA ANN	5	7,237.05	572,412	726,728
5	1244982	LEVEL 3 COMMUNICATIONS LLC	1	6,572.95	558,929	558,929
6	1423392	CENTURYLINK	2	6,182.17	525,700	525,700
7	1404693	C & S DEVELOPMENTS INC	19	5,839.58	482,633	593,524
8	1478939	WALKER RICHARD J & ALLISON A	3	5,423.95	429,040	667,477
9	1350307	VALENCIA JERRY L & JULIE E	1	5,391.69	426,453	528,373
10	1469611	VANMASTRIGT WILLIAM	1	5,337.58	422,173	579,084

The software application we use to process property tax information in Lane County, Ascend, assigns party numbers to each individual listed on an account. When new records are entered or current records are updated, the system checks for an exact match on the name. If an exact match is found, the same party number is assigned. If no exact match is found, a new party number is assigned.

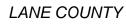




Top Taxpayers for Tax Year 2017 For Tax District CITY OF OAKRIDGE

Rank	Party Number	TaxPayer Name	# of Parcels	Tax Amount	Assessed Amt	Market Amt
1	1511237	OAKRIDGE HOSPITALITY MANAGEMENT LLC	2	22,303.03	1,449,815	1,555,190
2	1183127	UNION PACIFIC RAILROAD CO	6	22,064.91	1,401,000	3,724,234
3	1504685	HOOFRIDGE LLC	5	21,399.60	1,362,402	1,786,447
4	1244982	LEVEL 3 COMMUNICATIONS LLC	1	17,942.90	1,189,469	1,189,469
5	1490574	HILAND RANCH PROPERTIES INC	25	15,680.96	1,005,941	1,005,941
6	1423392	CENTURYLINK	3	14,962.61	991,900	991,900
7	1087173	J DAVIDSON & SONS CONST CO INC	1	12,160.78	806,161	806,161
8	1323165	STAUB BROTHERS LLC	2	11,702.17	743,023	1,198,134
9	1388029	RICHARDSON ROBERT L & JUDITH J	3	11,060.97	702,311	1,252,573
10	1517431	ARBOR CREEK PROPERTIES LLC	12	10,794.19	686,090	1,702,505

The software application we use to process property tax information in Lane County, Ascend, assigns party numbers to each individual listed on an account. When new records are entered or current records are updated, the system checks for an exact match on the name. If an exact match is found, the same party number is assigned. If no exact match is found, a new party number is assigned.





Top Taxpayers for Tax Year 2017 For Tax District CITY OF SPRINGFIELD

Rank	Party Number	TaxPayer Name	# of Parcels	Tax Amount	Assessed Amt	Market Amt
1	1400229	IP EAT THREE LLC	20	3,768,713.05	304,784,093	306,458,960
2	1511214	BRFI GATEWAY LLC	6	1,285,788.25	73,987,847	97,529,168
3	1311822	MCKENZIE WILLAMETTE REGIONAL MEDICAL CTR	2	1,010,866.91	56,980,424	85,452,100
4	1138124	PEACEHEALTH	25	763,648.10	459,349,181	736,701,980
5	1411830	COMCAST CORPORATION	2	760,465.01	42,865,800	46,664,747
6	1507552	ROSBORO COMPANY LLC	10	554,433.90	32,235,483	32,417,972
7	1391914	RC SPRINGFIELD 2007 LLC	1	547,489.99	27,978,157	35,000,000
8	1175003	SYMANTEC CORPORATION	3	521,740.52	29,755,762	29,755,762
9	1365794	UNITED STATES BAKERY	11	514,660.38	29,181,631	29,872,256
10	1474940	HSRE NW SPEC CLINICS MOB LLC	1	476,690.17	28,682,270	44,734,449

The software application we use to process property tax information in Lane County, Ascend, assigns party numbers to each individual listed on an account. When new records are entered or current records are updated, the system checks for an exact match on the name. If an exact match is found, the same party number is assigned. If no exact match is found, a new party number is assigned.





Top Taxpayers for Tax Year 2017 For Tax District CITY OF VENETA

Rank	Party Number	TaxPayer Name	# of Parcels	Tax Amount	Assessed Amt	Market Amt
1	1448969	LU LU LLC	2	109,325.14	6,311,592	6,311,592
2	1382259	ATR LAND LLC	30	83,776.79	4,678,098	7,656,848
3	1334741	SHALIMAR MOBILE HOME PARK LLC	2	46,155.80	2,530,638	3,345,404
4	1433067	HOLTE ARDIS	2	38,490.33	2,119,457	2,325,400
5	1301093	HAMMER-VENETA LLC	1	36,436.23	1,997,732	3,428,306
6	1053068	EMERALD PUD	4	29,513.45	1,705,000	1,705,000
7	1423392	CENTURYLINK	4	28,400.77	1,639,700	1,639,700
8	1403286	HAYDEN HOMES LLC	13	26,583.62	1,457,531	2,287,597
9	1389148	FERN RIDGE SELF STORAGE LLC	4	24,145.61	1,347,737	2,541,821
10	1494696	SOCIETY OF ST.PIUS X SOUTHWEST DISTRICT INC	3	23,545.47	1,290,955	2,018,714

The software application we use to process property tax information in Lane County, Ascend, assigns party numbers to each individual listed on an account. When new records are entered or current records are updated, the system checks for an exact match on the name. If an exact match is found, the same party number is assigned. If no exact match is found, a new party number is assigned.



LANE COUNTY

Top Taxpayers for Tax Year 2017 For Tax District CITY OF WESTFIR

Rank	Party Number	TaxPayer Name	# of Parcels	Tax Amount	Assessed Amt	Market Amt
1	1244982	LEVEL 3 COMMUNICATIONS LLC	1	7,993.21	493,076	493,076

The software application we use to process property tax information in Lane County, Ascend, assigns party numbers to each individual listed on an account. When new records are entered or current records are updated, the system checks for an exact match on the name. If an exact match is found, the same party number is assigned. If no exact match is found, a new party number is assigned.





Top Taxpayers for Tax Year 2017 For Tax District BAILEY SPENCER RURAL FIRE PROTECTION DIS

Rank	Party Number	TaxPayer Name	# of Parcels	Tax Amount	Assessed Amt	Market Amt
1	1394771	LANZ BRENT S	2	16,611.54	1,280,954	2,590,671
2	1464039	BODEN DISCLAIMER TRUST	4	10,576.71	819,951	1,256,486
3	1423740	WOLFE MICHAEL L & DENISE L	1	9,033.49	801,190	1,096,323
4	1443745	CHAPPELL JAY H	1	8,873.14	787,717	865,791
5	1506578	HIRONS JOHN L	1	8,678.64	669,230	1,038,374
6	1500192	GREAT CIRCLE TRUST	1	8,453.66	651,881	959,282
7	1150277	RIEDMAN RICHARD M	2	8,437.36	653,317	1,036,136
8	1219733	MONTGOMERY DENISE CUDDEBACK	1	8,344.17	705,193	839,907
9	1378539	YOUNG MICHAEL T & KATHERINE L	1	7,690.02	592,995	924,318
10	1295644	VELARDE JOAN K	1	7,520.92	660,697	727,563

The software application we use to process property tax information in Lane County, Ascend, assigns party numbers to each individual listed on an account. When new records are entered or current records are updated, the system checks for an exact match on the name. If an exact match is found, the same party number is assigned. If no exact match is found, a new party number is assigned.





Top Taxpayers for Tax Year 2017 For Tax District COBURG RURAL FIRE PROTECTION DISTRICT

Rank	Party Number	TaxPayer Name	# of Parcels	Tax Amount	Assessed Amt	Market Amt
1	1475892	APEL EXTRUSIONS INC	4	266,297.25	17,966,271	19,142,220
2	1508760	REARS MFG CO	2	121,110.96	7,655,042	10,748,130
3	1518328	CHAIRMAN WAY LLC	4	93,012.61	6,416,962	6,416,962
4	1053068	EMERALD PUD	5	92,452.08	9,251,000	9,251,000
5	1430928	LOJO PROPERTIES LLC	3	81,608.13	5,162,699	7,160,800
6	1475593	REARS MANUFACTURING COMPANY	3	74,787.37	5,159,600	5,159,600
7	1317494	GEORGIA 01 LLC	3	71,820.54	4,918,536	5,356,740
8	1494237	EUGENE PREMIER RV RESORT LLC	4	69,840.18	4,413,867	11,095,592
9	1284376	COBURG 5 LLC	7	67,881.30	4,290,067	8,118,967
10	1079066	HERTZ EQUIPMENT RENTAL CORP	1	64,002.02	4,415,516	4,415,516

The software application we use to process property tax information in Lane County, Ascend, assigns party numbers to each individual listed on an account. When new records are entered or current records are updated, the system checks for an exact match on the name. If an exact match is found, the same party number is assigned. If no exact match is found, a new party number is assigned.





Top Taxpayers for Tax Year 2017 For Tax District DEXTER RURAL FIRE PROTECTION DISTRICT

Rank	Party Number	TaxPayer Name	# of Parcels	Tax Amount	Assessed Amt	Market Amt
1	1053068	EMERALD PUD	3	33,578.75	3,135,000	3,135,000
2	1133147	ON THE WAY INC	3	12,202.85	1,056,671	1,370,683
3	1189065	BJ REAL PROPERTIES LLC	4	11,144.35	996,035	1,444,617
4	1008006	ASHWORTH FAMILY TRUST	1	10,464.75	444,548	444,548
5	1489159	DEXTER OAKS COOPERATIVE	4	10,166.59	904,440	1,609,878
6	1437642	SHEPARD INVESTMENT GROUP LLC	1	9,485.02	844,637	2,219,100
7	1468082	TIMOTHY CLINE LIVING TRUST	2	9,465.86	842,931	1,069,446
8	1415587	KENNETH G FRIEDKIN II 1995 TRUST	3	8,752.42	779,399	1,029,299
9	1318196	GREEN JAMES A & BETH L	1	8,336.62	771,163	781,103
10	1415155	WILLETT TIMOTHY CHARLES & MICHELLE EBLE	1	7,901.51	703,626	1,021,272

The software application we use to process property tax information in Lane County, Ascend, assigns party numbers to each individual listed on an account. When new records are entered or current records are updated, the system checks for an exact match on the name. If an exact match is found, the same party number is assigned. If no exact match is found, a new party number is assigned.





Top Taxpayers for Tax Year 2017 For Tax District EUGENE RURAL FIRE PROTECTION DISTRICT 1

Rank	Party Number	TaxPayer Name	# of Parcels	Tax Amount	Assessed Amt	Market Amt
1	1295932	FISHER BROADCASTING-OREGON TV LLC	4	42,814.86	3,822,721	3,942,578
2	1432248	JDN PROPERTIES II LLC	2	22,828.84	1,749,622	2,881,063
3	1471969	SINCLAIR TELEVISION OF OREGON LLC	1	19,295.50	1,749,999	1,749,999
4	1473778	JAIMY ISUANI TRUST	1	17,449.51	1,337,521	1,877,919
5	1400856	ZAUNER RONALD & MARGO GREENE	3	17,232.60	1,375,116	1,811,651
6	1400194	VERIZON COMMUNICATIONS	1	16,770.53	1,521,000	1,521,000
7	1099026	KOSEK PETER	1	15,249.78	1,314,381	1,465,864
8	1326728	HAUGLAND ALEXANDER D	2	14,263.80	1,159,616	1,442,141
9	1319553	KIEFER JOHN P II & CORINNE R	1	13,452.33	1,061,558	1,411,075
10	1497770	LOW-BEER ANTHONY	1	13,157.03	998,016	1,431,635

The software application we use to process property tax information in Lane County, Ascend, assigns party numbers to each individual listed on an account. When new records are entered or current records are updated, the system checks for an exact match on the name. If an exact match is found, the same party number is assigned. If no exact match is found, a new party number is assigned.





Run: 10/12/2017 11:25:08 A

Top Taxpayers for Tax Year 2017 For Tax District GOSHEN RURAL FIRE PROTECTION DISTRICT

Rank	Party Number	TaxPayer Name	# of Parcels	Tax Amount	Assessed Amt	Market Amt
1	1208942	JOHNSON CRUSHERS INTERNATIONAL INC	7	133,153.02	12,838,462	12,855,187
2	1053068	EMERALD PUD	7	96,433.41	9,257,000	9,257,000
3	1193654	WILLAMETTE BEVERAGE CO	6	59,521.57	5,486,668	6,938,983
4	1518407	NORTHWEST PIPELINE LLC	4	41,876.36	3,442,000	3,442,000
5	1130492	NORTHWEST NATURAL GAS CO	5	40,882.14	3,238,000	3,238,000
6	1434807	HENTON COLBY	8	36,290.05	3,499,297	3,560,977
7	1355457	GOSHEN FOREST PRODUCTS	1	36,122.70	3,485,100	3,485,100
8	1400194	VERIZON COMMUNICATIONS	4	32,322.42	1,988,000	1,988,000
9	1324243	SOUTH EUGENE STORAGE LLC	2	23,545.41	2,170,404	5,042,116
10	1406969	WEYERHAEUSER NR COMPANY	5	22,971.73	2,117,522	3,806,843

The software application we use to process property tax information in Lane County, Ascend, assigns party numbers to each individual listed on an account. When new records are entered or current records are updated, the system checks for an exact match on the name. If an exact match is found, the same party number is assigned. If no exact match is found, a new party number is assigned.



LANE COUNTY

Top Taxpayers for Tax Year 2017 For Tax District HAZELDELL RURAL FIRE PROTECTION DISTRICT

Rank	Party Number	TaxPayer Name	# of Parcels	Tax Amount	Assessed Amt	Market Amt
1	1392606	WESTFIR INVESTMENTS LLC	2	12,376.85	1,099,061	4,060,118
2	1253675	MORITZ EUGENE D	8	5,987.26	531,164	859,813
3	1032804	CIRCLE BAR PROPRIETARY	1	5,555.99	493,370	603,721

The software application we use to process property tax information in Lane County, Ascend, assigns party numbers to each individual listed on an account. When new records are entered or current records are updated, the system checks for an exact match on the name. If an exact match is found, the same party number is assigned. If no exact match is found, a new party number is assigned.





Top Taxpayers for Tax Year 2017 For Tax District JUNCTION CITY RURAL FIRE PROTECTION DIST

Rank	Party Number	TaxPayer Name	# of Parcels	Tax Amount	Assessed Amt	Market Amt
1	1490447	WINNEBAGO INDUSTRIES INC	9	192,313.51	11,618,166	12,376,033
2	1053068	EMERALD PUD	8	159,341.78	14,945,000	14,945,000
3	1224271	MID-VALLEY PROPERTIES OF OREGON LLC	1	112,750.71	6,825,186	9,506,648
4	1155477	SAFEWAY INC STORE #386	2	70,006.09	4,237,708	4,887,473
5	1130492	NORTHWEST NATURAL GAS CO	7	63,479.57	4,800,000	4,800,000
6	1411830	COMCAST CORPORATION	2	63,087.22	5,235,700	5,699,709
7	1455486	FC RANGER RE JUNCTION CITY (OR) LLC	1	61,987.95	3,846,098	3,846,098
8	1468574	JC-BIOMETHANE LLC	3	59,931.01	5,707,958	6,299,650
9	1160831	SHADOW HILLS COUNTRY CLUB	2	59,635.87	5,603,293	6,539,095
10	1002557	ACTA LIMITED PARTNERSHIP	6	56,397.48	3,438,765	4,171,768

The software application we use to process property tax information in Lane County, Ascend, assigns party numbers to each individual listed on an account. When new records are entered or current records are updated, the system checks for an exact match on the name. If an exact match is found, the same party number is assigned. If no exact match is found, a new party number is assigned.



LANE COUNTY

Top Taxpayers for Tax Year 2017 For Tax District LAKE CREEK RURAL FIRE PROTECTION DIST

Rank	Party Number	TaxPayer Name	# of Parcels	Tax Amount	Assessed Amt	Market Amt
1	1465864	CIRCLE OF CHILDREN	1	9,742.08	962,210	962,210

The software application we use to process property tax information in Lane County, Ascend, assigns party numbers to each individual listed on an account. When new records are entered or current records are updated, the system checks for an exact match on the name. If an exact match is found, the same party number is assigned. If no exact match is found, a new party number is assigned.





Top Taxpayers for Tax Year 2017 For Tax District LANE FIRE AUTHORITY

Rank	Party Number	TaxPayer Name	# of Parcels	Tax Amount	Assessed Amt	Market Amt
1	1160295	SENECA SAWMILL CO	13	778,879.56	73,269,239	75,666,948
2	1415747	SENECA SUSTAINABLE ENERGY LLC	5	490,051.89	46,183,385	46,183,385
3	1160801	SFPP LP	20	348,504.47	32,807,777	33,596,305
4	1053068	EMERALD PUD	13	190,573.59	16,288,000	16,288,000
5	1465552	ATTUNE FOODS LLC	2	190,119.89	17,917,245	17,917,245
6	1382435	GEORGIA PACIFIC CHEMICALS LLC	3	173,524.87	16,337,038	16,371,550
7	1244982	LEVEL 3 COMMUNICATIONS LLC	8	164,024.09	15,436,777	15,436,777
8	1433725	NORTHWEST HARDWOODS INC	8	154,088.58	14,462,871	14,996,918
9	1427234	STATES INDUSTRIES LLC	7	119,900.43	11,289,217	11,979,628
10	1402532	PETERSON PACIFIC CORP	3	119,209.08	10,654,515	11,642,832

The software application we use to process property tax information in Lane County, Ascend, assigns party numbers to each individual listed on an account. When new records are entered or current records are updated, the system checks for an exact match on the name. If an exact match is found, the same party number is assigned. If no exact match is found, a new party number is assigned.



Top Taxpayers for Tax Year 2017 For Tax District LORANE RURAL FIRE PROTECTION DISTRICT

Rank	Party Number	TaxPayer Name	# of Parcels	Tax Amount	Assessed Amt	Market Amt
1	1241900	KING ESTATE WINERY LIMITED PARTNERSHIP	6	20,765.95	1,742,739	4,010,563
2	1053068	EMERALD PUD	1	13,801.57	1,341,000	1,341,000
3	1459754	KESTER LINDE G	1	8,359.54	789,510	836,290
4	1372998	TANDROW JAMES M	2	6,579.34	545,395	725,369
5	1030335	CERNOZUBOV-DIGMAN KATARINA	2	5,770.38	551,941	852,140
6	1355407	DVORAK RICHARD T	1	5,259.07	425,656	624,812

The software application we use to process property tax information in Lane County, Ascend, assigns party numbers to each individual listed on an account. When new records are entered or current records are updated, the system checks for an exact match on the name. If an exact match is found, the same party number is assigned. If no exact match is found, a new party number is assigned.





Top Taxpayers for Tax Year 2017 For Tax District LOWELL RURAL FIRE PROTECTION DISTRICT

Rank	Party Number	TaxPayer Name	# of Parcels	Tax Amount	Assessed Amt	Market Amt
1	1244982	LEVEL 3 COMMUNICATIONS LLC	2	26,422.35	2,626,876	2,626,876
2	1182000	TU-MAC INC	1	21,797.08	1,853,510	1,853,510
3	1429718	FALL CREEK STEWART FARM LLC	1	20,518.47	1,957,533	3,925,310
4	1116544	MCDOUGAL NORMAN N	5	17,491.72	1,678,258	2,301,346
5	1108464	LOWELL INDUSTRIAL DEVELOPMENT	3	16,479.16	1,396,807	1,407,380
6	1317880	GEORGE WILLIAM D & RUTH M	7	11,303.42	898,294	1,333,645
7	1399994	HAYDEN LYNETTE A	1	10,218.78	1,033,150	1,153,852
8	1163571	SIMPSON KERNEY J	1	8,981.37	874,617	1,015,007
9	1053068	EMERALD PUD	1	8,888.31	926,000	926,000
10	1255449	SENN LAURENCE E & CYNTHIA M	1	8,188.99	789,880	991,177

The software application we use to process property tax information in Lane County, Ascend, assigns party numbers to each individual listed on an account. When new records are entered or current records are updated, the system checks for an exact match on the name. If an exact match is found, the same party number is assigned. If no exact match is found, a new party number is assigned.





Run: 10/12/2017 11:25:08 A

Top Taxpayers for Tax Year 2017 For Tax District MAPLETON FIRE DEPARTMENT

Rank	Party Number	TaxPayer Name	# of Parcels	Tax Amount	Assessed Amt	Market Amt
1	1030269	CENTRAL LINCOLN PUD	5	29,646.90	2,572,000	2,572,000
2	1042502	DAVIDSON INDUSTRIES INC	12	17,658.36	1,504,100	1,684,028
3	1455440	SIUSLAW LAND AND CATTLE LLC	11	13,638.60	1,079,684	1,541,067
4	1423392	CENTURYLINK	5	10,738.63	924,600	924,600
5	1034283	COAST ROAD CONSTRUCTION INC	1	10,078.79	859,986	859,986
6	1411819	CHARTER COMMUNICATIONS	2	8,287.18	709,200	777,542
7	1299329	MCCOY DONALD L	4	6,969.84	570,216	671,432
8	1400194	VERIZON COMMUNICATIONS	1	5,769.76	515,000	515,000
9	1254408	FOSS DELORES J TE	2	5,208.50	422,542	488,566

The software application we use to process property tax information in Lane County, Ascend, assigns party numbers to each individual listed on an account. When new records are entered or current records are updated, the system checks for an exact match on the name. If an exact match is found, the same party number is assigned. If no exact match is found, a new party number is assigned.





Top Taxpayers for Tax Year 2017 For Tax District MCKENZIE RURAL FIRE PROTECTION DISTRICT

Rank	Party Number	TaxPayer Name	# of Parcels	Tax Amount	Assessed Amt	Market Amt
1	1463948	41496 MCKENZIE LLC	1	15,233.34	1,469,203	1,516,961
2	1271701	ROSCOE DIVINE LLC	6	14,621.54	1,367,854	1,954,557
3	1393527	BECK JOINT TRUST	1	14,281.20	1,336,015	1,757,742
4	1497643	MCKENZIE DEERHORN LANDING LLC	29	13,642.51	1,279,812	2,028,715
5	1423392	CENTURYLINK	5	13,408.05	1,339,100	1,339,100
6	1400194	VERIZON COMMUNICATIONS	2	12,750.74	1,326,000	1,326,000
7	1473775	MAXWELL WILSON FAMILY TRUST	1	11,864.37	1,249,407	2,079,820
8	1442697	DAVID & SANDRA OSWALT IRREVOCABLE TRUST	1	11,539.10	1,073,292	1,201,221
9	1316839	LEWELLEN MIRIAM C	3	11,538.27	1,079,413	1,485,714
10	1269285	THOMASON ARLEN R TE	3	11,080.65	1,082,362	1,089,191

The software application we use to process property tax information in Lane County, Ascend, assigns party numbers to each individual listed on an account. When new records are entered or current records are updated, the system checks for an exact match on the name. If an exact match is found, the same party number is assigned. If no exact match is found, a new party number is assigned.





Top Taxpayers for Tax Year 2017 For Tax District MOHAWK VALLEY RURAL FIRE PROTECTION DIST

Rank	Party Number	TaxPayer Name	# of Parcels	Tax Amount	Assessed Amt	Market Amt
1	1053068	EMERALD PUD	6	112,727.38	10,847,000	10,847,000
2	1168827	SPRINGFIELD COUNTRY CLUB	6	16,413.98	1,631,777	1,632,123
3	1489210	SPRINGFIELD RV & BOAT STORAGE LLC	5	14,454.58	1,371,339	2,414,953
4	1193650	WILLAMETTANS INC	2	11,456.10	1,007,493	2,779,302
5	1489838	KAREN G WEISSMAN-REID REVOKABLE TRUST	2	11,421.46	986,902	1,224,386
6	1448388	ALC2 PROPERTIES LLC	2	11,189.50	1,061,482	1,523,500
7	1178760	THOMPSON JAMES E & LEEANN	1	10,067.80	965,854	1,075,782
8	1425690	CLAEYS DONALD W & KATHLEEN O	1	9,888.29	890,707	1,016,247
9	1468156	ROBERTA M BOLLING LIVING TRUST	1	9,093.77	890,260	918,183
10	1418529	ALLENDER BRIAN & LAUREL C	1	9,027.54	883,310	911,969

The software application we use to process property tax information in Lane County, Ascend, assigns party numbers to each individual listed on an account. When new records are entered or current records are updated, the system checks for an exact match on the name. If an exact match is found, the same party number is assigned. If no exact match is found, a new party number is assigned.



LANE COUNTY

Top Taxpayers for Tax Year 2017 For Tax District MONROE RURAL FIRE PROTECTION DISTRICT 5J

Rank	Party Number	TaxPayer Name	# of Parcels	Tax Amount	Assessed Amt	Market Amt
1	1123154	MONROE GOLF LLC	4	18,191.78	2,089,729	2,139,187
2	1097251	KITCHEN RICHARD C & JEAN M	1	6,014.32	562,396	625,994
3	1388856	HAGEY DAVID E & LAURA	1	5,119.91	484,093	898,783
4	1365760	MASSEY PAUL W	1	5,093.88	481,632	885,355

The software application we use to process property tax information in Lane County, Ascend, assigns party numbers to each individual listed on an account. When new records are entered or current records are updated, the system checks for an exact match on the name. If an exact match is found, the same party number is assigned. If no exact match is found, a new party number is assigned.





Top Taxpayers for Tax Year 2017 For Tax District PLEASANT HILL RURAL FIRE PROTECTION DIST

Rank	Party Number	TaxPayer Name	# of Parcels	Tax Amount	Assessed Amt	Market Amt
1	1053068	EMERALD PUD	3	86,000.63	8,667,000	8,667,000
2	1116556	MCDOUGAL RICHARD N	2	39,093.85	3,432,037	3,432,037
3	1130492	NORTHWEST NATURAL GAS CO	3	27,732.22	2,804,000	2,804,000
4	1514038	CARVER COLIN T & DOAN STEPHANIE C	2	20,253.33	514,187	603,693
5	1395860	ZIEMSKI GLENN	1	19,341.94	1,856,642	2,042,718
6	1116532	MCDOUGAL FOUNDATION INC	1	18,982.46	1,822,135	2,765,000
7	1474873	BELLA CASA MHC LLC	2	17,383.10	1,668,612	3,429,472
8	1391778	WILEY MOUNTAIN INC	2	15,824.43	1,592,955	1,592,955
9	1433775	CSC HOLDINGS LLC	5	15,595.73	1,497,043	2,856,913
10	1467826	PISGAH PUBLIC MARKET LLC	9	15,358.57	1,536,909	1,584,159

The software application we use to process property tax information in Lane County, Ascend, assigns party numbers to each individual listed on an account. When new records are entered or current records are updated, the system checks for an exact match on the name. If an exact match is found, the same party number is assigned. If no exact match is found, a new party number is assigned.



Top Taxpayers for Tax Year 2017 For Tax District SANTA CLARA RURAL FIRE PROTECTION DIST

Rank	Party Number	TaxPayer Name	# of Parcels	Tax Amount	Assessed Amt	Market Amt
1	1044955	DELTA PROPERTY CO	42	93,011.16	8,795,215	13,199,011
2	1130492	NORTHWEST NATURAL GAS CO	11	56,494.66	5,558,000	5,558,000
3	1366147	CEDAR TREE MANAGEMENT COMPANY	2	24,958.69	2,068,000	5,458,828
4	1251315	ATKINS DALE E TE	1	13,935.38	1,168,171	1,623,997
5	1423392	CENTURYLINK	8	11,562.11	1,155,400	1,155,400
6	1013045	BEAT CLYDE R & NORMA J	12	11,490.10	979,504	2,215,995
7	1044509	DEFOE RONALD MAJOR	2	10,108.10	983,772	1,344,809
8	1411830	COMCAST CORPORATION	1	10,052.41	964,600	1,050,087
9	1154699	RUSH JANICE M	4	9,072.74	754,380	1,113,414
10	1067786	GOSS DARLENE L	1	8,940.85	740,811	1,380,648

The software application we use to process property tax information in Lane County, Ascend, assigns party numbers to each individual listed on an account. When new records are entered or current records are updated, the system checks for an exact match on the name. If an exact match is found, the same party number is assigned. If no exact match is found, a new party number is assigned.





Top Taxpayers for Tax Year 2017 For Tax District SIUSLAW VALLEY FIRE & RESCUE

Rank	Party Number	TaxPayer Name	# of Parcels	Tax Amount	Assessed Amt	Market Amt
1	1030269	CENTRAL LINCOLN PUD	21	283,302.62	24,426,000	24,426,000
2	1411819	CHARTER COMMUNICATIONS	3	160,492.10	12,063,800	13,226,318
3	1225849	FRED MEYER STORES INC	1	123,269.46	8,873,030	10,950,272
4	1395935	SPRUCE PARTNERS LLC	16	105,101.20	7,621,659	8,528,484
5	1155476	SAFEWAY INC STORE #363	1	69,338.44	4,991,034	7,615,496
6	1134039	OREGON PACIFIC BANKING CO	3	60,998.48	4,398,434	4,696,056
7	1399084	HANSON ROBERT J	8	46,963.19	3,382,652	4,453,540
8	1423392	CENTURYLINK	7	44,436.49	3,413,000	3,413,000
9	1468045	RW RAD FLORENCE LLC	1	40,641.45	2,988,935	2,988,935
10	1184052	VAN DEVENDER KENNETH J TE	3	38,853.02	2,796,670	4,133,872

The software application we use to process property tax information in Lane County, Ascend, assigns party numbers to each individual listed on an account. When new records are entered or current records are updated, the system checks for an exact match on the name. If an exact match is found, the same party number is assigned. If no exact match is found, a new party number is assigned.





Top Taxpayers for Tax Year 2017 For Tax District SOUTH LANE COUNTY FIRE & RESCUE

Rank	Party Number	TaxPayer Name	# of Parcels	Tax Amount	Assessed Amt	Market Amt
1	1404462	WEYERHAEUSER NR COMPANY	10	390,581.14	36,915,783	37,113,589
2	1053068	EMERALD PUD	9	262,321.47	23,236,714	23,252,802
3	1236746	WAL-MART REAL ESTATE BUSINESS TRUST	1	187,534.33	10,206,672	16,837,059
4	1411819	CHARTER COMMUNICATIONS	4	165,796.59	10,096,100	11,069,004
5	1130492	NORTHWEST NATURAL GAS CO	10	160,415.92	11,955,000	11,955,000
6	1135628	PACIFICORP (PP&L)	13	133,035.38	9,801,000	9,801,000
7	1423392	CENTURYLINK	16	125,227.16	8,859,900	8,859,900
8	1155475	SAFEWAY INC STORE #1458	3	94,781.04	5,236,397	5,862,563
9	1410565	GREGORY A FALK LLC	1	85,107.38	4,632,022	7,625,146
10	1334690	PLISKA INVESTMENTS LLC	27	80,401.36	5,439,603	7,891,109

The software application we use to process property tax information in Lane County, Ascend, assigns party numbers to each individual listed on an account. When new records are entered or current records are updated, the system checks for an exact match on the name. If an exact match is found, the same party number is assigned. If no exact match is found, a new party number is assigned.



LANE COUNTY

Top Taxpayers for Tax Year 2017 For Tax District SWISSHOME DEADWOOD RURAL FIRE PROTECTION

Rank	Party Number	TaxPayer Name	# of Parcels	Tax Amount	Assessed Amt	Market Amt
1	1281847	DIVERSIFIED WOOD RESOURCES LLC	6	16,584.92	1,412,022	1,459,955
2	1174913	SWISSHOME ENTERPRISES INC	4	9,845.75	771,020	1,183,666
3	1030269	CENTRAL LINCOLN PUD	3	5,415.45	469,000	469,000
4	1261537	DON WILBUR LIMITED PARTNERSHIP	2	5,164.59	410,695	464,081

The software application we use to process property tax information in Lane County, Ascend, assigns party numbers to each individual listed on an account. When new records are entered or current records are updated, the system checks for an exact match on the name. If an exact match is found, the same party number is assigned. If no exact match is found, a new party number is assigned.






Top Taxpayers for Tax Year 2017 For Tax District UPPER MCKENZIE RURAL FIRE PROTECTION DIS

Rank	Party Number	TaxPayer Name	# of Parcels	Tax Amount	Assessed Amt	Market Amt
1	1446827	INTERNATIONAL SPORTS TRAINING CENTER LLC	1	19,281.79	2,242,930	2,242,930
2	1193369	WILEY MTN INC	2	16,519.63	1,867,937	2,480,853
3	1365321	RUGGERI JAMES L & CAROL B	10	12,799.92	1,457,957	1,513,144
4	1509840	LEVIN WALLIS	1	11,655.27	1,276,521	1,757,930
5	1407649	DAY HOWARD M	1	8,622.71	952,411	1,026,184
6	1126260	MURPHY JUDITH P	2	7,769.93	836,474	956,594
7	1508562	PERKINS MCKENZIE 56743 LLC	2	7,672.51	825,805	1,003,052
8	1452468	SKY BLUE MANAGEMENT LLC	1	7,661.73	831,880	1,067,100
9	1423392	CENTURYLINK	3	7,428.90	791,900	791,900
10	1066083	GIUSTINA BROS	1	7,375.05	807,738	996,062

The software application we use to process property tax information in Lane County, Ascend, assigns party numbers to each individual listed on an account. When new records are entered or current records are updated, the system checks for an exact match on the name. If an exact match is found, the same party number is assigned. If no exact match is found, a new party number is assigned.





Top Taxpayers for Tax Year 2017 For Tax District WILLAKENZIE RURAL FIRE PROTECTION DIST

Rank	Party Number	TaxPayer Name	# of Parcels	Tax Amount	Assessed Amt	Market Amt
1	1461501	PACIFICSOURCE	1	40,166.86	3,477,288	3,477,288
2	1428943	PARKSIDE MHC LLC	2	31,553.07	2,429,874	3,126,895
3	1130492	NORTHWEST NATURAL GAS CO	5	26,477.82	2,230,000	2,230,000
4	1377062	CPM DEVELOPMENT CORPORATION	3	24,775.13	2,144,810	2,144,810
5	1501391	ENRIQUE RODRIGUEZ REVOCABLE LIVING TRUST	3	22,026.63	1,778,945	2,555,299
6	1386036	ES&GLP	3	21,976.29	1,789,221	2,610,505
7	1518407	NORTHWEST PIPELINE LLC	6	16,668.38	1,443,000	1,443,000
8	1419193	KNIFE RIVER CORPORATION - NORTHWEST	3	15,759.62	1,125,472	1,251,051
9	1397608	EUGENE SAND CONSTRUCTION INC	1	15,673.48	1,356,870	1,356,870
10	1193269	WILDISH LAND CO	4	13,044.85	956,227	2,583,263

The software application we use to process property tax information in Lane County, Ascend, assigns party numbers to each individual listed on an account. When new records are entered or current records are updated, the system checks for an exact match on the name. If an exact match is found, the same party number is assigned. If no exact match is found, a new party number is assigned.





Top Taxpayers for Tax Year 2017 For Tax District ZUMWALT RURAL FIRE PROTECTION DISTRICT

Rank	Party Number	TaxPayer Name	# of Parcels	Tax Amount	Assessed Amt	Market Amt
1	1444038	BARTELS PACKING INC	1	31,573.53	2,961,369	2,961,369
2	1491746	KAY & JUDY TOOLSON JOINT REVOCABLE TRUST	2	15,236.09	1,184,302	2,300,664
3	1237105	DECALESTA DARAN M & PAMELA L	1	11,113.85	926,145	1,130,341
4	1251317	WEINER AUSTIN L	2	10,765.15	977,690	1,870,310
5	1021152	BRAUN DREW H & AVALON A	1	10,748.90	875,186	1,129,978
6	1400194	VERIZON COMMUNICATIONS	1	10,003.40	924,000	924,000
7	1034785	COGSWELL CURTIS M & HELEN M	6	9,910.15	846,689	1,419,851
8	1258619	FED EX GROUND PCKG SYSTEM INC	1	9,435.75	885,006	885,006
9	1494071	FIERKE BRIAN	1	9,191.48	733,957	983,059
10	1383037	HART MERLIN R	1	8,436.39	706,569	863,957

The software application we use to process property tax information in Lane County, Ascend, assigns party numbers to each individual listed on an account. When new records are entered or current records are updated, the system checks for an exact match on the name. If an exact match is found, the same party number is assigned. If no exact match is found, a new party number is assigned.



LANE COUNTY

Top Taxpayers for Tax Year 2017 For Tax District ALSEA SCHOOL DISTRICT 7J

Rank	Party Number	TaxPayer Name	# of Parcels	Tax Amount	Assessed Amt	Market Amt
1	1253045	WEYERHAEUSER COMPANY	10	6,032.59	854,439	1,331,367

The software application we use to process property tax information in Lane County, Ascend, assigns party numbers to each individual listed on an account. When new records are entered or current records are updated, the system checks for an exact match on the name. If an exact match is found, the same party number is assigned. If no exact match is found, a new party number is assigned.



Top Taxpayers for Tax Year 2017 For Tax District BETHEL SCHOOL DISTRICT 52

Rank	Party Number	TaxPayer Name	# of Parcels	Tax Amount	Assessed Amt	Market Amt
1	1400194	VERIZON COMMUNICATIONS	3	1,106,387.60	67,381,000	67,381,000
2	1160295	SENECA SAWMILL CO	14	782,163.34	73,652,312	76,050,021
3	1404462	WEYERHAEUSER NR COMPANY	9	604,945.55	36,812,186	37,222,101
4	1437642	SHEPARD INVESTMENT GROUP LLC	51	506,595.32	30,168,755	38,082,363
5	1415747	SENECA SUSTAINABLE ENERGY LLC	5	490,051.89	46,183,385	46,183,385
6	1160801	SFPP LP	20	348,029.55	32,764,777	33,553,305
7	1506655	COMMONS AT PILOT BUTTE LLC	2	345,123.28	20,565,621	35,332,863
8	1390150	FLAKEBOARD AMERICA LTD	4	317,733.57	19,311,894	19,441,715
9	1175319	TAFT GROUP I INC	2	285,235.86	16,946,964	26,360,859
10	1119877	METROPOLITAN LIFE INS CO	3	249,976.27	14,978,005	28,848,106

The software application we use to process property tax information in Lane County, Ascend, assigns party numbers to each individual listed on an account. When new records are entered or current records are updated, the system checks for an exact match on the name. If an exact match is found, the same party number is assigned. If no exact match is found, a new party number is assigned.



LANE COUNTY

Top Taxpayers for Tax Year 2017 For Tax District BLACHLY SCHOOL DISTRICT 90

Rank	Party Number	TaxPayer Name	# of Parcels	Tax Amount	Assessed Amt	Market Amt
1	1253045	WEYERHAEUSER COMPANY	96	45,660.78	5,692,034	10,118,942
2	1465864	CIRCLE OF CHILDREN	1	9,742.08	962,210	962,210
3	1506762	FRANKLIN-CLARKSON TIMBER CO LLC	6	5,197.94	650,262	1,014,372
4	1455957	GAMACHE NATHAN & SARA	6	5,164.90	507,746	857,941

The software application we use to process property tax information in Lane County, Ascend, assigns party numbers to each individual listed on an account. When new records are entered or current records are updated, the system checks for an exact match on the name. If an exact match is found, the same party number is assigned. If no exact match is found, a new party number is assigned.





Top Taxpayers for Tax Year 2017 For Tax District CRESWELL SCHOOL DISTRICT 40

Rank	Party Number	TaxPayer Name	# of Parcels	Tax Amount	Assessed Amt	Market Amt
1	1053068	EMERALD PUD	5	83,428.55	6,883,000	6,883,000
2	1334690	PLISKA INVESTMENTS LLC	27	80,401.36	5,439,603	7,891,109
3	1423392	CENTURYLINK	9	72,203.38	5,467,800	5,467,800
4	1411819	CHARTER COMMUNICATIONS	2	64,060.80	4,412,400	4,837,598
5	1130492	NORTHWEST NATURAL GAS CO	5	53,882.17	4,131,000	4,131,000
6	1224388	MALK LLC	4	48,415.61	3,244,384	6,007,868
7	1518407	NORTHWEST PIPELINE LLC	6	48,320.24	4,004,420	4,016,700
8	1135628	PACIFICORP (PP&L)	7	43,629.90	3,651,000	3,651,000
9	1408114	COLUMBIA STATE BANK	2	41,253.29	2,763,909	5,286,177
10	1389872	RIVERWOOD MHC LLC	2	37,671.03	3,078,052	5,375,006

The software application we use to process property tax information in Lane County, Ascend, assigns party numbers to each individual listed on an account. When new records are entered or current records are updated, the system checks for an exact match on the name. If an exact match is found, the same party number is assigned. If no exact match is found, a new party number is assigned.



Top Taxpayers for Tax Year 2017 For Tax District CROW-APPLEGATE-LORANE SCHOOL DISTRICT 66

Rank	Party Number	TaxPayer Name	# of Parcels	Tax Amount	Assessed Amt	Market Amt
1	1440461	OXBOW TIMBER I LLC	194	190,594.44	18,533,192	30,767,775
2	1241900	KING ESTATE WINERY LIMITED PARTNERSHIP	11	118,649.94	13,868,158	17,619,919
3	1253045	WEYERHAEUSER COMPANY	77	68,279.31	6,653,031	12,001,826
4	1507552	ROSBORO COMPANY LLC	8	48,515.43	4,904,252	4,910,945
5	1053068	EMERALD PUD	5	26,452.57	2,660,000	2,660,000
6	1261335	KING ESTATE WINERY LP	2	19,747.72	2,455,483	2,461,525
7	1021858	BRIGGS HILL INVESTMENTS INC	2	14,984.79	1,515,420	1,515,420
8	1449331	LRTILLC	15	13,337.70	1,303,010	2,037,404
9	1459754	KESTER LINDE G	3	11,915.45	1,103,099	1,466,370
10	1061903	FRYE PAMELA L	2	9,693.28	981,466	1,773,728


The software application we use to process property tax information in Lane County, Ascend, assigns party numbers to each individual listed on an account. When new records are entered or current records are updated, the system checks for an exact match on the name. If an exact match is found, the same party number is assigned. If no exact match is found, a new party number is assigned.



Top Taxpayers for Tax Year 2017 For Tax District EUGENE SCHOOL DISTRICT 4J

Rank	Party Number	TaxPayer Name	# of Parcels	Tax Amount	Assessed Amt	Market Amt
1	1411830	COMCAST CORPORATION	3	2,741,463.86	159,993,800	174,173,120
2	1359672	VALLEY RIVER CENTER	13	2,100,061.92	123,128,734	143,638,484
3	1138124	PEACEHEALTH	39	1,272,969.25	658,364,435	1,023,144,161
4	1230342	MCKAY INVESTMENT COMPANY LLC	7	1,011,198.55	59,883,007	86,951,908
5	1423392	CENTURYLINK	35	920,745.55	56,953,600	56,953,600
6	1312855	CHASE VILLAGE LLC	3	767,623.82	41,071,146	75,252,121
7	1130492	NORTHWEST NATURAL GAS CO	28	753,145.77	50,008,000	50,008,000
8	1437642	SHEPARD INVESTMENT GROUP LLC	44	694,798.22	38,043,823	57,742,106
9	1462302	ACC OP LLC GARDEN AVENUE	3	685,738.03	36,702,675	64,636,690
10	1464959	OREGON VA1C LLC	2	618,254.45	34,160,341	50,565,814

The software application we use to process property tax information in Lane County, Ascend, assigns party numbers to each individual listed on an account. When new records are entered or current records are updated, the system checks for an exact match on the name. If an exact match is found, the same party number is assigned. If no exact match is found, a new party number is assigned.





Top Taxpayers for Tax Year 2017 For Tax District FERN RIDGE SCHOOL DISTRICT 28J

Rank	Party Number	TaxPayer Name	# of Parcels	Tax Amount	Assessed Amt	Market Amt
1	1440461	OXBOW TIMBER I LLC	122	128,138.78	12,289,749	19,860,784
2	1053068	EMERALD PUD	9	114,835.38	9,065,000	9,065,000
3	1448969	LULULLC	2	109,325.14	6,311,592	6,311,592
4	1382259	ATR LAND LLC	31	85,033.07	4,780,069	7,881,911
5	1435198	SENECA NOTI LLC	17	83,038.48	7,121,755	7,630,796
6	1334741	SHALIMAR MOBILE HOME PARK LLC	2	46,155.80	2,530,638	3,345,404
7	1057190	FERN RIDGE SHORES LLC	3	42,369.28	3,460,267	4,988,963
8	1433067	HOLTE ARDIS	2	38,490.33	2,119,457	2,325,400
9	1423392	CENTURYLINK	11	36,916.88	2,376,900	2,376,900
10	1301093	HAMMER-VENETA LLC	1	36,436.23	1,997,732	3,428,306

The software application we use to process property tax information in Lane County, Ascend, assigns party numbers to each individual listed on an account. When new records are entered or current records are updated, the system checks for an exact match on the name. If an exact match is found, the same party number is assigned. If no exact match is found, a new party number is assigned.





Top Taxpayers for Tax Year 2017 For Tax District HARRISBURG SCHOOL DISTRICT 7

Rank	Party Number	TaxPayer Name	# of Parcels	Tax Amount	Assessed Amt	Market Amt
1	1053068	EMERALD PUD	3	37,448.35	3,930,000	3,930,000
2	1518407	NORTHWEST PIPELINE LLC	1	17,715.03	1,865,800	1,865,800
3	1076640	HAYWORTH FAMILY LTD PTRSHP	10	16,324.62	1,620,531	4,501,337
4	1468905	VALLEY FRESH FOOD INC	2	11,718.28	1,208,268	1,580,223
5	1110628	MAGNUSON NORMAN D & DEBRA K	1	7,947.74	795,705	874,274
6	1298019	HESCOCK KYLE V & LISA B	1	6,147.84	610,098	800,538
7	1314644	DETERING WALLACE GLEN	9	6,139.83	584,749	2,364,687
8	1511108	RUTHERFORD JUSTIN D & TANJA G	2	5,889.21	579,590	857,178
9	1456860	SPURLOCK BENJAMIN	1	5,801.55	575,905	764,402
10	1076642	HAYWORTH FARMS INC	4	5,304.94	526,607	1,860,173

The software application we use to process property tax information in Lane County, Ascend, assigns party numbers to each individual listed on an account. When new records are entered or current records are updated, the system checks for an exact match on the name. If an exact match is found, the same party number is assigned. If no exact match is found, a new party number is assigned.



LANELY ORCCON

Top Taxpayers for Tax Year 2017 For Tax District JUNCTION CITY SCHOOL DISTRICT 69

Rank	Party Number	TaxPayer Name	# of Parcels	Tax Amount	Assessed Amt	Market Amt
1	1053068	EMERALD PUD	17	202,285.39	18,961,000	18,961,000
2	1490447	WINNEBAGO INDUSTRIES INC	9	192,313.51	11,618,166	12,376,033
3	1224271	MID-VALLEY PROPERTIES OF OREGON LLC	1	112,750.71	6,825,186	9,506,648
4	1130492	NORTHWEST NATURAL GAS CO	16	73,814.91	5,747,000	5,747,000
5	1155477	SAFEWAY INC STORE #386	2	70,006.09	4,237,708	4,887,473
6	1411830	COMCAST CORPORATION	2	63,087.22	5,235,700	5,699,709
7	1455486	FC RANGER RE JUNCTION CITY (OR) LLC	1	61,987.95	3,846,098	3,846,098
8	1468574	JC-BIOMETHANE LLC	3	59,931.01	5,707,958	6,299,650
9	1160831	SHADOW HILLS COUNTRY CLUB	2	59,635.87	5,603,293	6,539,095
10	1002557	ACTA LIMITED PARTNERSHIP	6	56,397.48	3,438,765	4,171,768

The software application we use to process property tax information in Lane County, Ascend, assigns party numbers to each individual listed on an account. When new records are entered or current records are updated, the system checks for an exact match on the name. If an exact match is found, the same party number is assigned. If no exact match is found, a new party number is assigned.





Top Taxpayers for Tax Year 2017 For Tax District LANE COMMUNITY COLLEGE

Rank	Party Number	TaxPayer Name	# of Parcels	Tax Amount	Assessed Amt	Market Amt
1	1400229	IP EAT THREE LLC	23	3,769,418.52	304,861,835	306,625,193
2	1411830	COMCAST CORPORATION	9	3,565,432.82	208,134,400	226,580,141
3	1359672	VALLEY RIVER CENTER	13	2,100,061.92	123,128,734	143,638,484
4	1400194	VERIZON COMMUNICATIONS	53	1,723,831.45	110,046,000	110,046,000
5	1437642	SHEPARD INVESTMENT GROUP LLC	207	1,635,684.95	93,466,487	136,707,932
6	1423392	CENTURYLINK	182	1,557,611.17	100,479,300	100,479,300
7	1130492	NORTHWEST NATURAL GAS CO	89	1,536,206.85	106,087,000	106,087,000
8	1138124	PEACEHEALTH	49	1,305,205.92	661,019,656	1,027,873,918
9	1511214	BRFI GATEWAY LLC	6	1,285,788.25	73,987,847	97,529,168
10	1253045	WEYERHAEUSER COMPANY	1455	1,279,399.90	144,082,645	240,819,341

The software application we use to process property tax information in Lane County, Ascend, assigns party numbers to each individual listed on an account. When new records are entered or current records are updated, the system checks for an exact match on the name. If an exact match is found, the same party number is assigned. If no exact match is found, a new party number is assigned.





Top Taxpayers for Tax Year 2017 For Tax District LANE EDUCATION SERVICE DISTRICT

Rank	Party Number	TaxPayer Name	# of Parcels	Tax Amount	Assessed Amt	Market Amt
1	1400229	IP EAT THREE LLC	23	3,769,418.52	304,861,835	306,625,193
2	1411830	COMCAST CORPORATION	9	3,565,432.82	208,134,400	226,580,141
3	1359672	VALLEY RIVER CENTER	13	2,100,061.92	123,128,734	143,638,484
4	1400194	VERIZON COMMUNICATIONS	53	1,723,831.45	110,046,000	110,046,000
5	1437642	SHEPARD INVESTMENT GROUP LLC	207	1,635,684.95	93,466,487	136,707,932
6	1423392	CENTURYLINK	177	1,557,437.11	100,460,200	100,460,200
7	1130492	NORTHWEST NATURAL GAS CO	89	1,536,206.85	106,087,000	106,087,000
8	1138124	PEACEHEALTH	49	1,305,205.92	661,019,656	1,027,873,918
9	1511214	BRFI GATEWAY LLC	6	1,285,788.25	73,987,847	97,529,168
10	1253045	WEYERHAEUSER COMPANY	1455	1,279,399.90	144,082,645	240,819,341

The software application we use to process property tax information in Lane County, Ascend, assigns party numbers to each individual listed on an account. When new records are entered or current records are updated, the system checks for an exact match on the name. If an exact match is found, the same party number is assigned. If no exact match is found, a new party number is assigned.





Run: 10/12/2017 11:25:50 A

Top Taxpayers for Tax Year 2017 For Tax District LINCOLN COUNTY SCHOOL DISTRICT 143

Rank	Party Number	TaxPayer Name	# of Parcels	Tax Amount	Assessed Amt	Market Amt
1	1364754	SEA PERCH RV RESORT LLC	41	10,933.92	1,434,248	1,547,537
2	1453606	OREGON RANCH HOUSE INC	1	9,018.28	1,177,450	1,318,115
3	1342565	NIAMY LLC	7	8,970.72	1,103,647	1,275,500
4	1338230	KLEMPAN KEN & JILL	1	8,496.50	1,108,820	1,437,672
5	1360745	ESSOE GABOR & KELLEY	1	7,815.41	1,019,238	1,122,857
6	1101127	LAMPHEAR WILLIAM J & P J	1	6,412.89	834,766	872,797
7	1380579	BUCK DAVID F	1	6,306.79	820,810	1,052,149
8	1416620	RAVAN KIP D & TERRI L	1	6,272.69	816,325	1,102,909
9	1030269	CENTRAL LINCOLN PUD	2	5,903.66	799,000	799,000
10	1095591	KESEY JOE H & SUSAN L	1	5,696.27	740,509	824,412

The software application we use to process property tax information in Lane County, Ascend, assigns party numbers to each individual listed on an account. When new records are entered or current records are updated, the system checks for an exact match on the name. If an exact match is found, the same party number is assigned. If no exact match is found, a new party number is assigned.





Top Taxpayers for Tax Year 2017 For Tax District LINN-BENTON-LINCOLN ESD

Rank	Party Number	TaxPayer Name	# of Parcels	Tax Amount	Assessed Amt	Market Amt
1	1053068	EMERALD PUD	3	37,448.35	3,930,000	3,930,000
2	1123154	MONROE GOLF LLC	6	19,946.24	2,327,805	2,400,057
3	1518407	NORTHWEST PIPELINE LLC	1	17,715.03	1,865,800	1,865,800
4	1076640	HAYWORTH FAMILY LTD PTRSHP	10	16,324.62	1,620,531	4,501,337
5	1468905	VALLEY FRESH FOOD INC	2	11,718.28	1,208,268	1,580,223
6	1364754	SEA PERCH RV RESORT LLC	41	10,933.92	1,434,248	1,547,537
7	1453606	OREGON RANCH HOUSE INC	1	9,018.28	1,177,450	1,318,115
8	1342565	NIAMY LLC	7	8,970.72	1,103,647	1,275,500
9	1338230	KLEMPAN KEN & JILL	1	8,496.50	1,108,820	1,437,672
10	1110628	MAGNUSON NORMAN D & DEBRA K	1	7,947.74	795,705	874,274

The software application we use to process property tax information in Lane County, Ascend, assigns party numbers to each individual listed on an account. When new records are entered or current records are updated, the system checks for an exact match on the name. If an exact match is found, the same party number is assigned. If no exact match is found, a new party number is assigned.



LANE COUNTY COUNTY

Top Taxpayers for Tax Year 2017 For Tax District LOWELL SCHOOL DISTRICT 71

Rank	Party Number	TaxPayer Name	# of Parcels	Tax Amount	Assessed Amt	Market Amt
1	1253045	WEYERHAEUSER COMPANY	92	76,198.96	9,799,175	15,456,453
2	1244982	LEVEL 3 COMMUNICATIONS LLC	3	62,184.08	7,808,533	7,808,533
3	1183127	UNION PACIFIC RAILROAD CO	2	31,427.24	4,037,000	10,731,430
4	1116544	MCDOUGAL NORMAN N	10	22,054.29	2,231,899	3,172,902
5	1182000	TU-MAC INC	1	21,797.08	1,853,510	1,853,510
6	1429718	FALL CREEK STEWART FARM LLC	1	20,518.47	1,957,533	3,925,310
7	1108464	LOWELL INDUSTRIAL DEVELOPMENT	3	16,479.16	1,396,807	1,407,380
8	1317880	GEORGE WILLIAM D & RUTH M	7	11,303.42	898,294	1,333,645
9	1399994	HAYDEN LYNETTE A	2	10,289.75	1,033,756	1,202,438
10	1053068	EMERALD PUD	2	9,390.86	983,000	983,000

The software application we use to process property tax information in Lane County, Ascend, assigns party numbers to each individual listed on an account. When new records are entered or current records are updated, the system checks for an exact match on the name. If an exact match is found, the same party number is assigned. If no exact match is found, a new party number is assigned.





Top Taxpayers for Tax Year 2017 For Tax District MAPLETON SCHOOL DISTRICT 32

Rank	Party Number	TaxPayer Name	# of Parcels	Tax Amount	Assessed Amt	Market Amt
1	1506762	FRANKLIN-CLARKSON TIMBER CO LLC	124	84,356.23	8,568,398	14,205,841
2	1030269	CENTRAL LINCOLN PUD	19	41,207.44	3,688,000	3,688,000
3	1455440	SIUSLAW LAND AND CATTLE LLC	31	21,395.45	1,778,989	4,212,488
4	1440461	OXBOW TIMBER I LLC	31	21,089.80	2,185,506	3,461,539
5	1314712	PLUM CREEK TIMBERLANDS LP	26	19,389.41	1,965,142	3,051,508
6	1042502	DAVIDSON INDUSTRIES INC	14	18,360.42	1,571,822	2,097,398
7	1281847	DIVERSIFIED WOOD RESOURCES LLC	10	17,750.25	1,507,061	1,753,410
8	1444759	NEW GROWTH LLC	26	14,347.02	1,438,209	2,537,117
9	1423392	CENTURYLINK	12	11,050.94	955,500	955,500
10	1174913	SWISSHOME ENTERPRISES INC	5	10,565.61	833,439	1,287,056

The software application we use to process property tax information in Lane County, Ascend, assigns party numbers to each individual listed on an account. When new records are entered or current records are updated, the system checks for an exact match on the name. If an exact match is found, the same party number is assigned. If no exact match is found, a new party number is assigned.



Top Taxpayers for Tax Year 2017 For Tax District MARCOLA SCHOOL DISTRICT 79J

Rank	Party Number	TaxPayer Name	# of Parcels	Tax Amount	Assessed Amt	Market Amt
1	1253045	WEYERHAEUSER COMPANY	161	208,943.43	22,093,792	36,607,804
2	1053068	EMERALD PUD	3	48,653.65	4,502,000	4,502,000
3	1193650	WILLAMETTANS INC	3	12,700.04	1,135,259	2,907,068
4	1089293	JENSEN JERALD J & C D	2	8,869.34	770,577	1,243,115
5	1264831	RUTAN ROGER & KAREN	3	8,693.61	769,705	979,573
6	1385571	SELANDER RICHARD L & TONI M	1	8,063.09	733,165	796,379
7	1515676	POMEROY CHARLES EDWARD & MARCIA JENEAN	2	7,637.64	668,104	799,858
8	1497124	MORGAN KERRY P & MITCHELL P	1	7,079.60	633,952	659,691
9	1477910	HOGUE JANET DIANE	1	6,860.43	711,961	1,203,571
10	1430924	WONDRA NORBERT F	2	6,827.15	609,197	724,330

The software application we use to process property tax information in Lane County, Ascend, assigns party numbers to each individual listed on an account. When new records are entered or current records are updated, the system checks for an exact match on the name. If an exact match is found, the same party number is assigned. If no exact match is found, a new party number is assigned.





Run: 10/12/2017 11:25:50 A

Top Taxpayers for Tax Year 2017 For Tax District MCKENZIE SCHOOL DISTRICT 68

Rank	Party Number	TaxPayer Name	# of Parcels	Tax Amount	Assessed Amt	Market Amt
1	1253045	WEYERHAEUSER COMPANY	141	168,079.22	22,605,271	35,245,658
2	1506762	FRANKLIN-CLARKSON TIMBER CO LLC	109	64,499.22	8,607,790	13,923,556
3	1180201	TOKATEE LAND CO LTD PTRSHP	1	26,731.40	3,595,153	5,986,903
4	1446827	INTERNATIONAL SPORTS TRAINING CENTER LLC	2	21,072.60	2,468,595	2,608,960
5	1193369	WILEY MTN INC	4	19,395.52	2,200,332	3,800,042
6	1509840	LEVIN WALLIS	3	13,598.91	1,542,707	2,058,631
7	1365321	RUGGERI JAMES L & CAROL B	10	12,799.92	1,457,957	1,513,144
8	1066117	GIUSTINA LAND & TIMBER CO	29	12,151.65	1,634,298	3,054,251
9	1473775	MAXWELL WILSON FAMILY TRUST	2	11,940.69	1,250,229	2,451,095
10	1499228	BOWERS-QUESADA ANN P	2	10,988.95	1,202,339	1,255,425

The software application we use to process property tax information in Lane County, Ascend, assigns party numbers to each individual listed on an account. When new records are entered or current records are updated, the system checks for an exact match on the name. If an exact match is found, the same party number is assigned. If no exact match is found, a new party number is assigned.



LANE COUNTY

Top Taxpayers for Tax Year 2017 For Tax District MONROE SCHOOL DISTRICT 1J

Rank	Party Number	TaxPayer Name	# of Parcels	Tax Amount	Assessed Amt	Market Amt
1	1123154	MONROE GOLF LLC	6	19,946.24	2,327,805	2,400,057

The software application we use to process property tax information in Lane County, Ascend, assigns party numbers to each individual listed on an account. When new records are entered or current records are updated, the system checks for an exact match on the name. If an exact match is found, the same party number is assigned. If no exact match is found, a new party number is assigned.





Run: 10/12/2017 11:25:50 A

Top Taxpayers for Tax Year 2017 For Tax District OAKRIDGE SCHOOL DISTRICT 76

Rank	Party Number	TaxPayer Name	# of Parcels	Tax Amount	Assessed Amt	Market Amt
1	1244982	LEVEL 3 COMMUNICATIONS LLC	4	142,577.06	16,457,352	16,457,352
2	1183127	UNION PACIFIC RAILROAD CO	9	136,516.30	14,773,000	39,223,342
3	1160304	SENECA TIMBER COMPANY LIMITED PTRSHP	54	58,769.74	6,873,816	10,728,913
4	1511237	OAKRIDGE HOSPITALITY MANAGEMENT LLC	2	22,303.03	1,449,815	1,555,190
5	1504685	HOOFRIDGE LLC	5	21,399.60	1,362,402	1,786,447
6	1181993	TTX COMPANY	3	16,985.76	2,079,700	2,079,700
7	1423392	CENTURYLINK	5	16,295.23	1,151,400	1,151,400
8	1490574	HILAND RANCH PROPERTIES INC	25	15,680.96	1,005,941	1,005,941
9	1135140	OWEN WILLIAM W JR	10	14,654.68	1,039,721	1,284,175
10	1087173	J DAVIDSON & SONS CONST CO INC	4	13,124.65	907,624	939,269

The software application we use to process property tax information in Lane County, Ascend, assigns party numbers to each individual listed on an account. When new records are entered or current records are updated, the system checks for an exact match on the name. If an exact match is found, the same party number is assigned. If no exact match is found, a new party number is assigned.





Top Taxpayers for Tax Year 2017 For Tax District PLEASANT HILL SCHOOL DISTRICT 1

Rank	Party Number	TaxPayer Name	# of Parcels	Tax Amount	Assessed Amt	Market Amt
1	1053068	EMERALD PUD	8	129,646.21	12,755,000	12,755,000
2	1116556	MCDOUGAL RICHARD N	2	39,093.85	3,432,037	3,432,037
3	1130492	NORTHWEST NATURAL GAS CO	3	31,633.42	3,211,000	3,211,000
4	1253045	WEYERHAEUSER COMPANY	43	28,829.98	3,097,525	4,997,528
5	1183127	UNION PACIFIC RAILROAD CO	4	28,720.94	3,078,728	8,327,206
6	1066117	GIUSTINA LAND & TIMBER CO	37	25,533.61	2,741,272	4,951,839
7	1108033	LOST CREEK TIMBER	22	22,170.00	2,380,186	3,998,242
8	1395860	ZIEMSKI GLENN	2	21,209.57	2,047,946	2,251,273
9	1514038	CARVER COLIN T & DOAN STEPHANIE C	2	20,253.33	514,187	603,693
10	1244982	LEVEL 3 COMMUNICATIONS LLC	3	19,542.77	2,017,398	2,017,398

The software application we use to process property tax information in Lane County, Ascend, assigns party numbers to each individual listed on an account. When new records are entered or current records are updated, the system checks for an exact match on the name. If an exact match is found, the same party number is assigned. If no exact match is found, a new party number is assigned.



Run: 10/12/2017 11:25:50 A



Top Taxpayers for Tax Year 2017 For Tax District SIUSLAW SCHOOL DISTRICT 97J

Rank	Party Number	TaxPayer Name	# of Parcels	Tax Amount	Assessed Amt	Market Amt
1	1030269	CENTRAL LINCOLN PUD	27	297,372.24	26,035,000	26,035,000
2	1411819	CHARTER COMMUNICATIONS	3	160,492.10	12,063,800	13,226,318
3	1225849	FRED MEYER STORES INC	1	123,269.46	8,873,030	10,950,272
4	1395935	SPRUCE PARTNERS LLC	16	105,101.20	7,621,659	8,528,484
5	1155476	SAFEWAY INC STORE #363	1	69,338.44	4,991,034	7,615,496
6	1134039	OREGON PACIFIC BANKING CO	3	60,998.48	4,398,434	4,696,056
7	1399084	HANSON ROBERT J	8	46,963.19	3,382,652	4,453,540
8	1159597	SEA LION CAVES	4	46,850.10	5,437,528	5,531,952
9	1471605	SPG PROPERTIES LLC	80	45,142.16	3,471,049	4,725,834
10	1423392	CENTURYLINK	8	44,660.21	3,438,900	3,438,900

The software application we use to process property tax information in Lane County, Ascend, assigns party numbers to each individual listed on an account. When new records are entered or current records are updated, the system checks for an exact match on the name. If an exact match is found, the same party number is assigned. If no exact match is found, a new party number is assigned.





Top Taxpayers for Tax Year 2017 For Tax District SOUTH LANE SCHOOL DISTRICT 45J

Rank	Party Number	TaxPayer Name	# of Parcels	Tax Amount	Assessed Amt	Market Amt
1	1253045	WEYERHAEUSER COMPANY	605	487,074.70	51,898,083	86,394,373
2	1404462	WEYERHAEUSER NR COMPANY	14	391,323.66	36,995,099	37,852,810
3	1236746	WAL-MART REAL ESTATE BUSINESS TRUST	1	187,534.33	10,206,672	16,837,059
4	1053068	EMERALD PUD	6	185,083.87	17,182,714	17,198,802
5	1135628	PACIFICORP (PP&L)	12	124,487.32	9,974,000	9,974,000
6	1130492	NORTHWEST NATURAL GAS CO	7	109,639.31	8,178,000	8,178,000
7	1411819	CHARTER COMMUNICATIONS	2	101,735.79	5,683,700	6,231,406
8	1155475	SAFEWAY INC STORE #1458	3	94,781.04	5,236,397	5,862,563
9	1410565	GREGORY A FALK LLC	1	85,107.38	4,632,022	7,625,146
10	1110613	MAGNOLIA GARDENS ASSISTED	1	77,603.05	4,223,594	4,887,700

The software application we use to process property tax information in Lane County, Ascend, assigns party numbers to each individual listed on an account. When new records are entered or current records are updated, the system checks for an exact match on the name. If an exact match is found, the same party number is assigned. If no exact match is found, a new party number is assigned.





Top Taxpayers for Tax Year 2017 For Tax District SPRINGFIELD SCHOOL DISTRICT 19

Rank	Party Number	TaxPayer Name	# of Parcels	Tax Amount	Assessed Amt	Market Amt
1	1400229	IP EAT THREE LLC	23	3,769,418.52	304,861,835	306,625,193
2	1511214	BRFI GATEWAY LLC	6	1,285,788.25	73,987,847	97,529,168
3	1311822	MCKENZIE WILLAMETTE REGIONAL MEDICAL CTR	2	1,010,866.91	56,980,424	85,452,100
4	1411830	COMCAST CORPORATION	2	760,465.01	42,865,800	46,664,747
5	1507552	ROSBORO COMPANY LLC	10	554,433.90	32,235,483	32,417,972
6	1096742	KINGSFORD MANUFACTURING CO	3	448,547.89	26,081,182	26,521,969
7	1483352	BORDEN CHEMICAL INC	8	446,082.50	25,947,049	26,018,714
8	1437642	SHEPARD INVESTMENT GROUP LLC	105	416,650.53	23,598,614	37,317,773
9	1386711	COUNTRYSIDE PARTNERS SPRINGFIELD LLC	5	408,737.50	23,039,666	32,005,232
10	1444817	ARCLIN USA LLC	6	365,095.95	20,810,629	20,810,629

The software application we use to process property tax information in Lane County, Ascend, assigns party numbers to each individual listed on an account. When new records are entered or current records are updated, the system checks for an exact match on the name. If an exact match is found, the same party number is assigned. If no exact match is found, a new party number is assigned.



LANE COUNTY

Top Taxpayers for Tax Year 2017 For Tax District BLUE RIVER WATER DISTRICT

Rank	Party Number	TaxPayer Name	# of Parcels	Tax Amount	Assessed Amt	Market Amt
1	1411819	CHARTER COMMUNICATIONS	1	6,999.07	698,000	765,262
2	1423392	CENTURYLINK	2	6,249.43	654,700	654,700
3	1407899	EARTH QUEST PARTNERS LLC	1	6,142.37	609,404	854,916
4	1422609	COSGROVE SUSAN F	1	5,338.56	523,083	579,095

The software application we use to process property tax information in Lane County, Ascend, assigns party numbers to each individual listed on an account. When new records are entered or current records are updated, the system checks for an exact match on the name. If an exact match is found, the same party number is assigned. If no exact match is found, a new party number is assigned.





Top Taxpayers for Tax Year 2017 For Tax District GLENWOOD WATER DISTRICT

Rank	Party Number	TaxPayer Name	# of Parcels	Tax Amount	Assessed Amt	Market Amt
1	1126862	MYRMO & SONS INC	2	61,977.61	3,956,160	3,956,160
2	1164082	SIX SAC SELF-STORAGE CORP	4	47,414.46	2,781,461	3,725,386
3	1193668	WILLAMETTE GRAYSTONE INC	8	45,935.72	2,854,729	3,786,102
4	1163994	WASTE CONNECTIONS INC	1	44,027.41	2,810,361	2,810,361
5	1520204	GUTIERREZ LEYVA RENE	2	35,794.31	2,101,109	4,355,201
6	1224152	ROTH & ROTH DBA	5	29,640.60	1,775,638	2,793,140
7	1273631	GREEN VALLEY ENDEAVORS LLC	14	29,445.35	1,731,008	2,620,717
8	1268449	RIVERSIDE MOBILE HOME COURT LLC	1	24,678.96	1,447,735	2,517,033
9	1375834	COCHRAN FAMILY INVESTMENTS LP	2	24,247.68	1,422,435	2,078,050
10	1253438	KAROTKO LLC	5	23,865.71	1,400,028	2,831,950

The software application we use to process property tax information in Lane County, Ascend, assigns party numbers to each individual listed on an account. When new records are entered or current records are updated, the system checks for an exact match on the name. If an exact match is found, the same party number is assigned. If no exact match is found, a new party number is assigned.





Top Taxpayers for Tax Year 2017 For Tax District JUNCTION CITY WATER CONTROL DISTRICT

Rank	Party Number	TaxPayer Name	# of Parcels	Tax Amount	Assessed Amt	Market Amt
1	1160295	SENECA SAWMILL CO	14	782,163.34	73,652,312	76,050,021
2	1415747	SENECA SUSTAINABLE ENERGY LLC	5	490,051.89	46,183,385	46,183,385
3	1160801	SFPP LP	22	351,364.12	33,085,777	33,874,305
4	1465552	ATTUNE FOODS LLC	2	190,119.89	17,917,245	17,917,245
5	1244982	LEVEL 3 COMMUNICATIONS LLC	8	174,638.02	16,498,377	16,498,377
6	1382435	GEORGIA PACIFIC CHEMICALS LLC	3	173,524.87	16,337,038	16,371,550
7	1225856	AIRPORT INDUSTRIAL PROPERTIES LLC	6	166,548.20	14,012,860	14,908,907
8	1433725	NORTHWEST HARDWOODS INC	8	154,088.58	14,462,871	14,996,918
9	1053068	EMERALD PUD	11	144,160.12	13,490,000	13,490,000
10	1468969	SKYWEST AIRLINES	1	143,809.74	16,120,000	22,093,401

The software application we use to process property tax information in Lane County, Ascend, assigns party numbers to each individual listed on an account. When new records are entered or current records are updated, the system checks for an exact match on the name. If an exact match is found, the same party number is assigned. If no exact match is found, a new party number is assigned.



LANE COUNTY

Top Taxpayers for Tax Year 2017 For Tax District MAPLETON WATER DISTRICT

Rank	Party Number	TaxPayer Name	# of Parcels	Tax Amount	Assessed Amt	Market Amt
1	1030269	CENTRAL LINCOLN PUD	5	13,595.40	1,177,000	1,177,000
2	1042502	DAVIDSON INDUSTRIES INC	6	10,943.66	932,666	938,753
3	1034283	COAST ROAD CONSTRUCTION INC	1	10,078.79	859,986	859,986
4	1423392	CENTURYLINK	4	9,942.37	853,900	853,900

The software application we use to process property tax information in Lane County, Ascend, assigns party numbers to each individual listed on an account. When new records are entered or current records are updated, the system checks for an exact match on the name. If an exact match is found, the same party number is assigned. If no exact match is found, a new party number is assigned.



Top Taxpayers for Tax Year 2017 For Tax District MARCOLA WATER DISTRICT

Rank	Party Number	TaxPayer Name	# of Parcels	Tax Amount	Assessed Amt	Market Amt
1	1338357	GREEN FRIEDA G	10	6,685.45	611,970	1,027,081
2	1397568	PROPP GLORIA ABBOTT	7	6,121.05	531,699	612,299
3	1423392	CENTURYLINK	4	5,826.73	521,100	521,100
4	1128513	NEU CHERYL	4	5,504.54	468,673	560,939
5	1053068	EMERALD PUD	2	5,000.27	445,000	445,000

The software application we use to process property tax information in Lane County, Ascend, assigns party numbers to each individual listed on an account. When new records are entered or current records are updated, the system checks for an exact match on the name. If an exact match is found, the same party number is assigned. If no exact match is found, a new party number is assigned.





Top Taxpayers for Tax Year 2017 For Tax District RAINBOW WATER & FIRE DISTRICT

Rank	Party Number	TaxPayer Name	# of Parcels	Tax Amount	Assessed Amt	Market Amt
1	1130492	NORTHWEST NATURAL GAS CO	4	44,606.45	3,478,000	3,478,000
2	1430648	KOENIG THOMAS W	18	39,472.88	2,688,652	4,140,555
3	1044085	DEAN JOHN J & SANDRA G	3	12,561.63	855,621	1,125,694
4	1413559	BRASHNYK GREGORY JR	3	8,952.21	724,740	910,792
5	1395017	PHILPOTT JEFFREY L	3	8,592.26	585,252	816,332
6	1433588	JOHNSON SHANE CURTIS	2	8,313.26	635,297	794,284
7	1474728	C & M MEAD TRUST	1	8,307.72	335,023	551,372
8	1157268	SCHACHNER LINDA L	1	7,662.39	521,915	597,611
9	1020824	BRANCH JAMES A & VIRGINIA L	1	7,466.09	604,429	767,149
10	1334745	BEDORTHA PAUL M & LISA M	1	7,405.51	616,199	634,591

The software application we use to process property tax information in Lane County, Ascend, assigns party numbers to each individual listed on an account. When new records are entered or current records are updated, the system checks for an exact match on the name. If an exact match is found, the same party number is assigned. If no exact match is found, a new party number is assigned.





Top Taxpayers for Tax Year 2017 For Tax District RIVER ROAD WATER CONTROL SUBDISTRICT 1

Rank	Party Number	TaxPayer Name	# of Parcels	Tax Amount	Assessed Amt	Market Amt
1	1411830	COMCAST CORPORATION	1	43,664.89	4,060,000	4,419,814
2	1053068	EMERALD PUD	5	34,423.44	3,353,000	3,353,000
3	1460728	HENDERSON RANDY R	2	13,738.93	1,277,458	2,272,439
4	1400194	VERIZON COMMUNICATIONS	1	8,426.69	814,000	814,000
5	1021721	BRICE BROS	7	7,648.12	710,911	2,098,371
6	1506520	AVAKIAN QUARREN KORKY	1	7,488.57	715,780	878,086
7	1351431	SANDERS ROYAL T III & ANN IRENE	1	6,445.96	599,351	805,280
8	1435450	COWGILL MALON L & LOLA	1	5,830.62	542,136	855,887
9	1097721	KLOSTER WILLIAM C & MARIAN	4	5,816.09	540,785	1,396,865
10	1433372	WOBBE CHARLES G & TAMERA S	1	5,779.24	537,359	622,947

The software application we use to process property tax information in Lane County, Ascend, assigns party numbers to each individual listed on an account. When new records are entered or current records are updated, the system checks for an exact match on the name. If an exact match is found, the same party number is assigned. If no exact match is found, a new party number is assigned.





Top Taxpayers for Tax Year 2017 For Tax District RIVER ROAD WATER DISTRICT

Rank	Party Number	TaxPayer Name	# of Parcels	Tax Amount	Assessed Amt	Market Amt
1	1423392	CENTURYLINK	3	93,214.73	6,669,300	6,669,300
2	1130492	NORTHWEST NATURAL GAS CO	3	62,216.62	4,452,000	4,452,000
3	1379248	GREYSTONE PROPERTIES LLC	9	45,248.93	2,871,750	4,011,219
4	1437642	SHEPARD INVESTMENT GROUP LLC	10	27,242.59	1,862,272	2,113,839
5	1150852	RIVER ROAD PROPERTIES LLC	1	18,690.60	1,163,045	1,722,938
6	1182501	TUSKI BRIAN J	6	17,267.95	1,155,632	1,400,379
7	1108900	LUJAN MARIA A & MELCHOR	4	13,293.70	828,911	1,237,678
8	1320108	KOURT LLC	5	12,589.31	865,581	963,342
9	1498280	JOHN & CLAUDIA HARDWICK REVOCABLE TRUST	5	12,478.73	874,280	963,308
10	1247495	PACIFIC WONDERLAND INVESTMENTS LLC	1	10,316.49	641,956	936,827

The software application we use to process property tax information in Lane County, Ascend, assigns party numbers to each individual listed on an account. When new records are entered or current records are updated, the system checks for an exact match on the name. If an exact match is found, the same party number is assigned. If no exact match is found, a new party number is assigned.



LANE COUNTY

Top Taxpayers for Tax Year 2017 For Tax District ROW RIVER WATER DISTRICT

Rank	Party Number	TaxPayer Name	# of Parcels	Tax Amount	Assessed Amt	Market Amt
1	1364498	CARTER KELLY J FIX	1	5,257.30	554,510	742,858

The software application we use to process property tax information in Lane County, Ascend, assigns party numbers to each individual listed on an account. When new records are entered or current records are updated, the system checks for an exact match on the name. If an exact match is found, the same party number is assigned. If no exact match is found, a new party number is assigned.





Top Taxpayers for Tax Year 2017 For Tax District SANTA CLARA WATER DISTRICT

Rank	Party Number	TaxPayer Name	# of Parcels	Tax Amount	Assessed Amt	Market Amt
1	1130492	NORTHWEST NATURAL GAS CO	9	66,600.77	6,517,000	6,517,000
2	1366147	CEDAR TREE MANAGEMENT COMPANY	2	24,958.69	2,068,000	5,458,828
3	1251315	ATKINS DALE E TE	1	13,935.38	1,168,171	1,623,997
4	1423392	CENTURYLINK	6	11,808.77	1,177,800	1,177,800
5	1411830	COMCAST CORPORATION	1	10,052.41	964,600	1,050,087
6	1150513	RILEY MARY ELLEN	6	9,819.48	868,289	1,182,615
7	1031930	CHITTIM BRIAN J	4	9,671.93	826,620	908,178
8	1154699	RUSH JANICE M	4	9,072.74	754,380	1,113,414
9	1067786	GOSS DARLENE L	1	8,940.85	740,811	1,380,648
10	1466347	SAI GOLDEN FOOD & GAS LLC	1	8,863.10	734,369	1,093,230

The software application we use to process property tax information in Lane County, Ascend, assigns party numbers to each individual listed on an account. When new records are entered or current records are updated, the system checks for an exact match on the name. If an exact match is found, the same party number is assigned. If no exact match is found, a new party number is assigned.





Top Taxpayers for Tax Year 2017 For Tax District SHANGRI LA WATER DISTRICT

Rank	Party Number	TaxPayer Name	# of Parcels	Tax Amount	Assessed Amt	Market Amt
1	1375261	COSTAR GARRISON III & JANICE B	1	7,540.59	589,022	712,566
2	1505484	JANES THOMAS ROBERT & RIOS-JANES MARY ORTENCIA	1	6,743.20	526,183	593,947
3	1164467	SLATE JAMES L & VIRGINIA C	1	5,875.65	457,815	592,745
4	1460550	HUGHES DIANE	1	5,604.27	436,429	557,893
5	1517270	BREEN MARY AMELIA	1	5,442.18	428,876	553,062
6	1478065	WIEDENMANN NATHAN & STACY	2	5,392.08	424,947	574,756
7	1327527	GASEN RICHARD C	1	5,346.12	416,085	535,363
8	1289514	BASKERVILLE MARK J & JENNIFER	2	5,197.38	404,380	653,569

The software application we use to process property tax information in Lane County, Ascend, assigns party numbers to each individual listed on an account. When new records are entered or current records are updated, the system checks for an exact match on the name. If an exact match is found, the same party number is assigned. If no exact match is found, a new party number is assigned.



LANE COUNTY

Top Taxpayers for Tax Year 2017 For Tax District BLUE RIVER PARK AND RECREATION DIST

Rank	Party Number	TaxPayer Name	# of Parcels	Tax Amount	Assessed Amt	Market Amt
1	1411819	CHARTER COMMUNICATIONS	1	6,999.07	698,000	765,262
2	1423392	CENTURYLINK	2	6,249.43	654,700	654,700
3	1407899	EARTH QUEST PARTNERS LLC	1	6,142.37	609,404	854,916
4	1422609	COSGROVE SUSAN F	1	5,338.56	523,083	579,095

The software application we use to process property tax information in Lane County, Ascend, assigns party numbers to each individual listed on an account. When new records are entered or current records are updated, the system checks for an exact match on the name. If an exact match is found, the same party number is assigned. If no exact match is found, a new party number is assigned.





Top Taxpayers for Tax Year 2017 For Tax District CENTRAL LINCOLN PUD

Rank	Party Number	TaxPayer Name	# of Parcels	Tax Amount	Assessed Amt	Market Amt
1	1030269	CENTRAL LINCOLN PUD	39	330,369.07	29,032,000	29,032,000
2	1411819	CHARTER COMMUNICATIONS	5	168,779.28	12,773,000	14,003,860
3	1225849	FRED MEYER STORES INC	1	123,269.46	8,873,030	10,950,272
4	1395935	SPRUCE PARTNERS LLC	16	105,101.20	7,621,659	8,528,484
5	1155476	SAFEWAY INC STORE #363	1	69,338.44	4,991,034	7,615,496
6	1134039	OREGON PACIFIC BANKING CO	3	60,998.48	4,398,434	4,696,056
7	1423392	CENTURYLINK	14	55,550.41	4,378,600	4,378,600
8	1399084	HANSON ROBERT J	8	46,963.19	3,382,652	4,453,540
9	1159597	SEA LION CAVES	4	46,850.10	5,437,528	5,531,952
10	1471605	SPG PROPERTIES LLC	80	45,142.16	3,471,049	4,725,834

The software application we use to process property tax information in Lane County, Ascend, assigns party numbers to each individual listed on an account. When new records are entered or current records are updated, the system checks for an exact match on the name. If an exact match is found, the same party number is assigned. If no exact match is found, a new party number is assigned.





Top Taxpayers for Tax Year 2017 For Tax District COBURG URBAN RENEWAL DISTRICT

Rank	Party Number	TaxPayer Name	# of Parcels	Tax Amount	Assessed Amt	Market Amt
1	1475892	APEL EXTRUSIONS INC	4	266,297.25	17,966,271	19,142,220
2	1508760	REARS MFG CO	2	121,110.96	7,655,042	10,748,130
3	1518328	CHAIRMAN WAY LLC	4	93,012.61	6,416,962	6,416,962
4	1430928	LOJO PROPERTIES LLC	3	81,608.13	5,162,699	7,160,800
5	1475593	REARS MANUFACTURING COMPANY	3	74,787.37	5,159,600	5,159,600
6	1317494	GEORGIA 01 LLC	3	71,820.54	4,918,536	5,356,740
7	1494237	EUGENE PREMIER RV RESORT LLC	4	69,840.18	4,413,867	11,095,592
8	1284376	COBURG 5 LLC	7	67,881.30	4,290,067	8,118,967
9	1079066	HERTZ EQUIPMENT RENTAL CORP	1	64,002.02	4,415,516	4,415,516
10	1520473	BROOKFIELD HOLDINGS LLC	1	60,527.35	16,086	1,063,002

The software application we use to process property tax information in Lane County, Ascend, assigns party numbers to each individual listed on an account. When new records are entered or current records are updated, the system checks for an exact match on the name. If an exact match is found, the same party number is assigned. If no exact match is found, a new party number is assigned.



LANE COUNTY

Top Taxpayers for Tax Year 2017 For Tax District DEXTER SANITARY DISTRICT

Rank	Party Number	TaxPayer Name	# of Parcels	Tax Amount	Assessed Amt	Market Amt
1	1489159	DEXTER OAKS COOPERATIVE	4	10,166.59	904,440	1,609,878
2	1437642	SHEPARD INVESTMENT GROUP LLC	1	9,485.02	844,637	2,219,100
3	1121377	MILLER MICHAEL P	8	6,188.44	554,556	832,237

The software application we use to process property tax information in Lane County, Ascend, assigns party numbers to each individual listed on an account. When new records are entered or current records are updated, the system checks for an exact match on the name. If an exact match is found, the same party number is assigned. If no exact match is found, a new party number is assigned.





Top Taxpayers for Tax Year 2017 For Tax District EMERALD PEOPLES UTILITY DISTRICT

Rank	Party Number	TaxPayer Name	# of Parcels	Tax Amount	Assessed Amt	Market Amt
1	1053068	EMERALD PUD	87	1,098,316.55	102,407,714	102,423,802
2	1404462	WEYERHAEUSER NR COMPANY	13	399,032.81	37,478,547	38,008,775
3	1253045	WEYERHAEUSER COMPANY	409	318,696.37	33,783,086	60,427,609
4	1475892	APEL EXTRUSIONS INC	4	266,297.25	17,966,271	19,142,220
5	1130492	NORTHWEST NATURAL GAS CO	34	259,760.39	22,783,000	22,783,000
6	1208942	JOHNSON CRUSHERS INTERNATIONAL INC	6	129,110.18	12,451,807	12,461,493
7	1490447	WINNEBAGO INDUSTRIES INC	5	125,008.89	7,442,190	8,200,057
8	1508760	REARS MFG CO	2	121,110.96	7,655,042	10,748,130
9	1224271	MID-VALLEY PROPERTIES OF OREGON LLC	1	112,750.71	6,825,186	9,506,648
10	1448969	LULULLC	2	109,325.14	6,311,592	6,311,592

The software application we use to process property tax information in Lane County, Ascend, assigns party numbers to each individual listed on an account. When new records are entered or current records are updated, the system checks for an exact match on the name. If an exact match is found, the same party number is assigned. If no exact match is found, a new party number is assigned.





Top Taxpayers for Tax Year 2017 For Tax District EUGENE URBAN RENEWAL DOWNTOWN

Rank	Party Number	TaxPayer Name	# of Parcels	Tax Amount	Assessed Amt	Market Amt
1	1411830	COMCAST CORPORATION	1	2,731,365.57	159,024,800	173,118,243
2	1359672	VALLEY RIVER CENTER	13	2,100,061.92	123,128,734	143,638,484
3	1400194	VERIZON COMMUNICATIONS	5	1,427,735.52	86,452,000	86,452,000
4	1437642	SHEPARD INVESTMENT GROUP LLC	78	1,151,464.82	64,916,553	91,074,017
5	1230342	MCKAY INVESTMENT COMPANY LLC	7	1,011,198.55	59,883,007	86,951,908
6	1423392	CENTURYLINK	7	831,620.27	49,737,600	49,737,600
7	1312855	CHASE VILLAGE LLC	3	767,623.82	41,071,146	75,252,121
8	1130492	NORTHWEST NATURAL GAS CO	7	687,948.70	41,260,000	41,260,000
9	1462302	ACC OP LLC GARDEN AVENUE	3	685,738.03	36,702,675	64,636,690
10	1464959	OREGON VA1C LLC	2	618,254.45	34,160,341	50,565,814

The software application we use to process property tax information in Lane County, Ascend, assigns party numbers to each individual listed on an account. When new records are entered or current records are updated, the system checks for an exact match on the name. If an exact match is found, the same party number is assigned. If no exact match is found, a new party number is assigned.





Top Taxpayers for Tax Year 2017 For Tax District FERN RIDGE LIBRARY DISTRICT

Rank	Party Number	TaxPayer Name	# of Parcels	Tax Amount	Assessed Amt	Market Amt
1	1440461	OXBOW TIMBER I LLC	122	128,138.78	12,289,749	19,860,784
2	1053068	EMERALD PUD	9	114,835.38	9,065,000	9,065,000
3	1448969	LULULLC	2	109,325.14	6,311,592	6,311,592
4	1382259	ATR LAND LLC	31	85,033.07	4,780,069	7,881,911
5	1435198	SENECA NOTI LLC	17	83,038.48	7,121,755	7,630,796
6	1334741	SHALIMAR MOBILE HOME PARK LLC	2	46,155.80	2,530,638	3,345,404
7	1057190	FERN RIDGE SHORES LLC	3	42,369.28	3,460,267	4,988,963
8	1433067	HOLTE ARDIS	2	38,490.33	2,119,457	2,325,400
9	1423392	CENTURYLINK	11	36,916.88	2,376,900	2,376,900
10	1301093	HAMMER-VENETA LLC	1	36,436.23	1,997,732	3,428,306

The software application we use to process property tax information in Lane County, Ascend, assigns party numbers to each individual listed on an account. When new records are entered or current records are updated, the system checks for an exact match on the name. If an exact match is found, the same party number is assigned. If no exact match is found, a new party number is assigned.





Top Taxpayers for Tax Year 2017 For Tax District LANE LIBRARY DISTRICT

Rank	Party Number	TaxPayer Name	# of Parcels	Tax Amount	Assessed Amt	Market Amt
1	1053068	EMERALD PUD	5	83,428.55	6,883,000	6,883,000
2	1334690	PLISKA INVESTMENTS LLC	27	80,401.36	5,439,603	7,891,109
3	1423392	CENTURYLINK	9	72,203.38	5,467,800	5,467,800
4	1411819	CHARTER COMMUNICATIONS	1	57,726.29	3,869,100	4,241,943
5	1130492	NORTHWEST NATURAL GAS CO	5	53,882.17	4,131,000	4,131,000
6	1224388	MALK LLC	4	48,415.61	3,244,384	6,007,868
7	1518407	NORTHWEST PIPELINE LLC	6	48,320.24	4,004,420	4,016,700
8	1135628	PACIFICORP (PP&L)	7	43,629.90	3,651,000	3,651,000
9	1408114	COLUMBIA STATE BANK	2	41,253.29	2,763,909	5,286,177
10	1389872	RIVERWOOD MHC LLC	2	37,671.03	3,078,052	5,375,006

The software application we use to process property tax information in Lane County, Ascend, assigns party numbers to each individual listed on an account. When new records are entered or current records are updated, the system checks for an exact match on the name. If an exact match is found, the same party number is assigned. If no exact match is found, a new party number is assigned.



LANE COUNTY

Top Taxpayers for Tax Year 2017 For Tax District LEBLEU SPECIAL ROAD DISTRICT

Rank	Party Number	TaxPayer Name	# of Parcels	Tax Amount	Assessed Amt	Market Amt
1	1231004	LACEFIELD WILLIAM R & PATRICIA E	2	7,548.58	627,384	849,541
2	1241898	KING EDWARD JAMES	2	7,416.85	689,085	807,537
3	1246857	HEDBERG CONSTANCE A & LAWRENCE E	1	5,766.10	540,858	628,982

The software application we use to process property tax information in Lane County, Ascend, assigns party numbers to each individual listed on an account. When new records are entered or current records are updated, the system checks for an exact match on the name. If an exact match is found, the same party number is assigned. If no exact match is found, a new party number is assigned.



Top Taxpayers for Tax Year 2017 For Tax District PORT OF SIUSLAW

Rank	Party Number	TaxPayer Name	# of Parcels	Tax Amount	Assessed Amt	Market Amt
1	1030269	CENTRAL LINCOLN PUD	44	331,798.37	28,935,000	28,935,000
2	1440461	OXBOW TIMBER I LLC	304	275,984.36	27,040,141	43,327,216
3	1411819	CHARTER COMMUNICATIONS	5	168,779.28	12,773,000	14,003,860
4	1225849	FRED MEYER STORES INC	1	123,269.46	8,873,030	10,950,272
5	1253045	WEYERHAEUSER COMPANY	185	120,167.53	12,835,563	23,340,551
6	1241900	KING ESTATE WINERY LIMITED PARTNERSHIP	9	118,225.02	13,852,480	17,471,801
7	1395935	SPRUCE PARTNERS LLC	16	105,101.20	7,621,659	8,528,484
8	1506762	FRANKLIN-CLARKSON TIMBER CO LLC	140	99,340.04	10,161,394	16,675,738
9	1155476	SAFEWAY INC STORE #363	1	69,338.44	4,991,034	7,615,496
10	1134039	OREGON PACIFIC BANKING CO	3	60,998.48	4,398,434	4,696,056

The software application we use to process property tax information in Lane County, Ascend, assigns party numbers to each individual listed on an account. When new records are entered or current records are updated, the system checks for an exact match on the name. If an exact match is found, the same party number is assigned. If no exact match is found, a new party number is assigned.





Top Taxpayers for Tax Year 2017 For Tax District RIVER ROAD PARK & RECREATION DISTRICT

Rank	Party Number	TaxPayer Name	# of Parcels	Tax Amount	Assessed Amt	Market Amt
1	1423392	CENTURYLINK	4	93,329.52	6,677,800	6,677,800
2	1130492	NORTHWEST NATURAL GAS CO	4	65,957.26	4,729,000	4,729,000
3	1379248	GREYSTONE PROPERTIES LLC	9	45,248.93	2,871,750	4,011,219
4	1437642	SHEPARD INVESTMENT GROUP LLC	10	27,242.59	1,862,272	2,113,839
5	1150852	RIVER ROAD PROPERTIES LLC	1	18,690.60	1,163,045	1,722,938
6	1182501	TUSKI BRIAN J	6	17,267.95	1,155,632	1,400,379
7	1108900	LUJAN MARIA A & MELCHOR	4	13,293.70	828,911	1,237,678
8	1320108	KOURT LLC	5	12,589.31	865,581	963,342
9	1498280	JOHN & CLAUDIA HARDWICK REVOCABLE TRUST	5	12,478.73	874,280	963,308
10	1247495	PACIFIC WONDERLAND INVESTMENTS LLC	1	10,316.49	641,956	936,827

The software application we use to process property tax information in Lane County, Ascend, assigns party numbers to each individual listed on an account. When new records are entered or current records are updated, the system checks for an exact match on the name. If an exact match is found, the same party number is assigned. If no exact match is found, a new party number is assigned.





Top Taxpayers for Tax Year 2017 For Tax District SIUSLAW PUBLIC LIBRARY DISTRICT

Rank	Party Number	TaxPayer Name	# of Parcels	Tax Amount	Assessed Amt	Market Amt
1	1030269	CENTRAL LINCOLN PUD	28	295,318.56	25,289,000	25,289,000
2	1411819	CHARTER COMMUNICATIONS	2	145,664.89	10,630,100	11,654,461
3	1225849	FRED MEYER STORES INC	1	123,269.46	8,873,030	10,950,272
4	1395935	SPRUCE PARTNERS LLC	16	105,101.20	7,621,659	8,528,484
5	1155476	SAFEWAY INC STORE #363	1	69,338.44	4,991,034	7,615,496
6	1134039	OREGON PACIFIC BANKING CO	3	60,998.48	4,398,434	4,696,056
7	1423392	CENTURYLINK	6	51,550.89	3,995,800	3,995,800
8	1399084	HANSON ROBERT J	8	46,963.19	3,382,652	4,453,540
9	1471605	SPG PROPERTIES LLC	80	45,142.16	3,471,049	4,725,834
10	1468045	RW RAD FLORENCE LLC	1	40,641.45	2,988,935	2,988,935

The software application we use to process property tax information in Lane County, Ascend, assigns party numbers to each individual listed on an account. When new records are entered or current records are updated, the system checks for an exact match on the name. If an exact match is found, the same party number is assigned. If no exact match is found, a new party number is assigned.



Top Taxpayers for Tax Year 2017 For Tax District SPRINGFIELD ECONOMIC DEVELOPMENT AGENCY

Rank	Party Number	TaxPayer Name	# of Parcels	Tax Amount	Assessed Amt	Market Amt
1	1400229	IP EAT THREE LLC	20	3,768,713.05	304,784,093	306,458,960
2	1511214	BRFI GATEWAY LLC	6	1,285,788.25	73,987,847	97,529,168
3	1311822	MCKENZIE WILLAMETTE REGIONAL MEDICAL CTR	2	1,010,866.91	56,980,424	85,452,100
4	1138124	PEACEHEALTH	25	763,648.10	459,349,181	736,701,980
5	1411830	COMCAST CORPORATION	2	760,465.01	42,865,800	46,664,747
6	1507552	ROSBORO COMPANY LLC	10	554,433.90	32,235,483	32,417,972
7	1391914	RC SPRINGFIELD 2007 LLC	1	547,489.99	27,978,157	35,000,000
8	1175003	SYMANTEC CORPORATION	3	521,740.52	29,755,762	29,755,762
9	1365794	UNITED STATES BAKERY	11	514,660.38	29,181,631	29,872,256
10	1474940	HSRE NW SPEC CLINICS MOB LLC	1	476,690.17	28,682,270	44,734,449

The software application we use to process property tax information in Lane County, Ascend, assigns party numbers to each individual listed on an account. When new records are entered or current records are updated, the system checks for an exact match on the name. If an exact match is found, the same party number is assigned. If no exact match is found, a new party number is assigned.



LANE COUNTY COUNTY

Top Taxpayers for Tax Year 2017 For Tax District URBAN RENEWAL AGENCY OF FLORENCE

Rank	Party Number	TaxPayer Name	# of Parcels	Tax Amount	Assessed Amt	Market Amt
1	1411819	CHARTER COMMUNICATIONS	1	138,455.04	9,966,100	10,926,475
2	1030269	CENTRAL LINCOLN PUD	8	128,635.61	9,459,000	9,459,000
3	1225849	FRED MEYER STORES INC	1	123,269.46	8,873,030	10,950,272
4	1395935	SPRUCE PARTNERS LLC	16	105,101.20	7,621,659	8,528,484
5	1155476	SAFEWAY INC STORE #363	1	69,338.44	4,991,034	7,615,496
6	1134039	OREGON PACIFIC BANKING CO	3	60,998.48	4,398,434	4,696,056
7	1399084	HANSON ROBERT J	8	46,963.19	3,382,652	4,453,540
8	1471605	SPG PROPERTIES LLC	80	45,142.16	3,471,049	4,725,834
9	1468045	RW RAD FLORENCE LLC	1	40,641.45	2,988,935	2,988,935
10	1184052	VAN DEVENDER KENNETH J TE	3	38,853.02	2,796,670	4,133,872

The software application we use to process property tax information in Lane County, Ascend, assigns party numbers to each individual listed on an account. When new records are entered or current records are updated, the system checks for an exact match on the name. If an exact match is found, the same party number is assigned. If no exact match is found, a new party number is assigned.





Top Taxpayers for Tax Year 2017 For Tax District VENETA URBAN RENEWAL AGENCY

Rank	Party Number	TaxPayer Name	# of Parcels	Tax Amount	Assessed Amt	Market Amt
1	1448969	LU LU LLC	2	109,325.14	6,311,592	6,311,592
2	1382259	ATR LAND LLC	30	83,776.79	4,678,098	7,656,848
3	1334741	SHALIMAR MOBILE HOME PARK LLC	2	46,155.80	2,530,638	3,345,404
4	1433067	HOLTE ARDIS	2	38,490.33	2,119,457	2,325,400
5	1301093	HAMMER-VENETA LLC	1	36,436.23	1,997,732	3,428,306
6	1053068	EMERALD PUD	5	29,612.01	1,713,000	1,713,000
7	1423392	CENTURYLINK	4	28,400.77	1,639,700	1,639,700
8	1403286	HAYDEN HOMES LLC	13	26,583.62	1,457,531	2,287,597
9	1389148	FERN RIDGE SELF STORAGE LLC	4	24,145.61	1,347,737	2,541,821
10	1494696	SOCIETY OF ST.PIUS X SOUTHWEST DISTRICT INC	3	23,545.47	1,290,955	2,018,714

The software application we use to process property tax information in Lane County, Ascend, assigns party numbers to each individual listed on an account. When new records are entered or current records are updated, the system checks for an exact match on the name. If an exact match is found, the same party number is assigned. If no exact match is found, a new party number is assigned.



Top Taxpayers for Tax Year 2017 For Tax District WESTERN LANE AMBULANCE DISTRICT

Rank	Party Number	TaxPayer Name	# of Parcels	Tax Amount	Assessed Amt	Market Amt
1	1030269	CENTRAL LINCOLN PUD	46	338,579.68	29,723,000	29,723,000
2	1411819	CHARTER COMMUNICATIONS	5	168,779.28	12,773,000	14,003,860
3	1225849	FRED MEYER STORES INC	1	123,269.46	8,873,030	10,950,272
4	1395935	SPRUCE PARTNERS LLC	16	105,101.20	7,621,659	8,528,484
5	1506762	FRANKLIN-CLARKSON TIMBER CO LLC	125	84,241.98	8,555,242	14,134,146
6	1155476	SAFEWAY INC STORE #363	1	69,338.44	4,991,034	7,615,496
7	1134039	OREGON PACIFIC BANKING CO	3	60,998.48	4,398,434	4,696,056
8	1423392	CENTURYLINK	19	55,700.30	4,393,100	4,393,100
9	1444759	NEW GROWTH LLC	116	50,678.05	5,160,059	11,645,754
10	1399084	HANSON ROBERT J	8	46,963.19	3,382,652	4,453,540

The software application we use to process property tax information in Lane County, Ascend, assigns party numbers to each individual listed on an account. When new records are entered or current records are updated, the system checks for an exact match on the name. If an exact match is found, the same party number is assigned. If no exact match is found, a new party number is assigned.





Top Taxpayers for Tax Year 2017 For Tax District WILLAMALANE PARK & RECREATION DISTRICT

Rank	Party Number	TaxPayer Name	# of Parcels	Tax Amount	Assessed Amt	Market Amt
1	1400229	IP EAT THREE LLC	20	3,768,713.05	304,784,093	306,458,960
2	1511214	BRFI GATEWAY LLC	6	1,285,788.25	73,987,847	97,529,168
3	1311822	MCKENZIE WILLAMETTE REGIONAL MEDICAL CTR	2	1,010,866.91	56,980,424	85,452,100
4	1138124	PEACEHEALTH	25	763,648.10	459,349,181	736,701,980
5	1411830	COMCAST CORPORATION	2	760,465.01	42,865,800	46,664,747
6	1507552	ROSBORO COMPANY LLC	10	554,433.90	32,235,483	32,417,972
7	1391914	RC SPRINGFIELD 2007 LLC	1	547,489.99	27,978,157	35,000,000
8	1175003	SYMANTEC CORPORATION	3	521,740.52	29,755,762	29,755,762
9	1365794	UNITED STATES BAKERY	11	514,660.38	29,181,631	29,872,256
10	1474940	HSRE NW SPEC CLINICS MOB LLC	1	476,690.17	28,682,270	44,734,449

The software application we use to process property tax information in Lane County, Ascend, assigns party numbers to each individual listed on an account. When new records are entered or current records are updated, the system checks for an exact match on the name. If an exact match is found, the same party number is assigned. If no exact match is found, a new party number is assigned.